LONGFORD PARISH COUNCIL

www.longford-pc.gov.uk ~ Tel: 07759 118922

31st January 2024

I hereby give notice that the meeting of Longford Parish Council will be held in **Longford Village Hall** on **Tuesday 6**th **February 2024 at 7.00pm**.

Members of the Council are hereby summoned to attend for the purpose of transacting the business as set out below.

All residents of the Parish are welcome to attend and a period of 15 minutes is set aside for members of the public to raise questions.

Shiney

Julie Shirley, Clerk to Longford Parish Council

MEETING AGENDA 6th FEBRUARY 2024

- 1. To note attendance and apologies for absence
- 2. To receive declarations of interest in items on the agenda
- 3. To approve the minutes of the meeting held on 5th December 2023.
- 4. To receive an update on outstanding matters not on the agenda.

The meeting may be adjourned at this point for members of the Public to speak. (15 mins max)

Members of the public are welcome to speak during this agenda item regarding any matter they wish to bring to the attention of the Parish Council; the Parish Council is not permitted to make any decisions during the public session.

Once the public session is concluded, members of the public are invited to observe the remainder of the meeting but are not permitted to speak once the public session is concluded.

To receive a report from County Councillor To receive a report from the Borough Councillors

(5 mins) (5 mins)

5. Flooding (20 mins)

- a) To receive an update on the recent flooding issues and agree any actions required.
- To consider a storage solution for sandbags and sand to be available within Longford to allow for quicker response in future flood events.
- c) To consider the appointment of a Flood Warden(s).
- d) To consider drafting an Emergency Plan.

6. Finance / Procedures

(20 mins)

- a) To receive the latest bank reconciliations and budget versus spend report for the 2023/24 accounts.
- b) To receive an update on the review of the accounts (Cllr Meek)
- c) To appoint GAPTC for the independent audit 2023-24 at a cost of £215.
- d) To approve the quote to remove mistletoe from the maple tree on the playing field.
- e) To approve a donation to SARA.
- f) To consider 3 applications of weed-spray to the kerbside edges throughout Longford at a cost of £1215+VAT.
- g) To approve the invoices for payment.

7. Parks, Open Spaces & Allotments

(20 mins)

- a) To review and approve the 2024 ground maintenance tender specification.
- b) To approve the purchase of a cordless pressure washer at an approximate cost of £140 (Cllr Byers)
- c) To receive an update on tree planting / wildflower areas and make decisions as needed Cllr Byers
 - i. To purchase 6 x 1.8m tree stakes and 4 x 1.8m half logs to protect Mountain Ash and Horse Chestnut trees
 - ii. To purchase 1 ton of top soil to cover the bare roots of the Poplar trees
 - iii. To purchase tree stakes and guards to support the 12 orchard trees due to be planted February.

LONGFORD PARISH COUNCIL

www.longford-pc.gov.uk ~ Tel: 07759 118922

- d) To consider applying to the Tewkesbury Borough Council community orchard grant scheme.
- e) To approve the placement of the memorial plaque on the playing field bench.
- 8. To consider planning applications received since publication of the agenda.

9. Consultations

a) To consider a response to the Cheltenham, Gloucester and Tewkesbury Strategic and Local Plan (closes 12th March)

10. Highways:

- To receive an update from the Road Safety Working Group
- 11. To receive reports from representatives of Allotments, Finance, Personnel, Playing Field and Village Hall, for information only.

Next meeting: Tuesday 5th March 2024 7.00pm.

LONGFORD PARISH COUNCIL PO Box 2281, Gloucester, GL3 9GT

Email: clerk@longford-pc.gov.uk Tel: 07759 118922

Minutes of the Parish Council Meeting held on Tuesday 5th December 2023 at 7.00pm at Longford Village Hall

1. Attendance noted as

Cllrs J Ford (Chair), C Byers (Vice-Chair), G Bocking, K Doherty, L Gough, R Harris, R Meeks.

Also present: Mrs J Shirley (Clerk), Borough Cllr S Hands.

Members of public present: One member of public.

Apologies: Cllr C Young, Borough Cllr P Ockleton.

2. Declarations of interest in items on the agenda

None.

3. Approval of the minutes of the meeting held on 7th November 2023

Council resolved to approve the minutes of the meeting held on 7th November 2023. Proposed by Cllr Byers, seconded by Cllr Gough, all in favour.

4. Public Participation

A representative of the Longford Football Club addressed the meeting and requested that no more trees be planted on the playing field, due to the leaves dropping onto the football lines. There was also a discussion about the car parking and that the access to the overflow parking area becomes blocked by vehicles in the car park.

County Councillor Report: No report.

5. Finance / Procedures

- a) Council received the latest bank reconciliations and budget report for the 2023/24 accounts.
- b) Council reviewed the final draft of the budget for 2024/25 and noted that the taxbase won't be known until later this week. The Clerk recommended that Council approve that the Projects budget be adjusted up/down as required to ensure a 0% increase on the band D average council tax. Cllr Byers proposed accepting the draft budget and recommendation, seconded by Cllr Doherty. All in favour. **Action: Clerk** to submit precept request.
- c) Council noted that the NALC pay scales for 2023/24 have been agreed, backdated to 1st April 2023, any arrears to be paid with the December salary payment.
- d) Council approved payment of invoices; Action: Cllr Ford and Cllr Byers to authorise the online payments. Clerk's salary to be paid by monthly standing order from January 2024 onwards.

Invoice date	Details	Gross
08/11/23	Edge IT Systems Ltd	£183.90
31/12/23	HMRC Q3	£435.61
01/12/23	Redhand	£1056.00
13/11/23	BJ Unwin Forestry Consultancy Ltd	£480.00
30/11/23	Salaries November & December 2023	Confidential

6. Parks, Open Spaces & Allotments

a) A report was received from Cllr Byers regarding the community orchard and wildflower areas on the playing field and Sivell Close. Six more trees have been planted in the community orchard and the walnut tree that died has been replaced. All orchard trees have been mulched around the bases. A further six trees to be planted this coming weekend, along with several other maintenance activities. Additional tree supports needed for the horse chestnut and rowan trees. Cllr Byers would like Council to purchase a cordless pressure washer to clean the play surfaces, to be added to the next agenda. Action: Clerk.

Signed 104	Date
------------	------

LONGFORD PARISH COUNCIL PO Box 2281, Gloucester, GL3 9GT

Email: clerk@longford-pc.gov.uk Tel: 07759 118922

- b) Council received the tree inspection report and list of recommended works. Some of the minor works can be undertaken by the working group. The playing field working group and the Clerk to meet to go through the priorities and request quotes to budget for the larger works. **Action: Working Group / Clerk.**
- c) Council considered signage for overflow car park and agreed to purchase one "Overflow Car Parking" sign size 400x300mm at a cost of £19.13+VAT and a post at a cost of £106.33+VAT. **Action: Clerk** to order the sign and post and discuss with the village hall committee regarding road markings to keep the emergency access points clear.
- d) Council considered its response to the Biodiversity Duty and resolved to adopt the model policy as drafted, proposed by Cllr Byers and seconded by Cllr Doherty, all in favour. The action plan to be reviewed annually in the autumn. **Action: Clerk.**
- e) The next playing field working party date is 9th December to plant trees in the community orchard. A further working party date will also be organised potentially 20th January.

Borough Councillor Report: Cllr Hands reported that the section 106 review is almost complete, and we will be advised if there is any s106 monies due to the parish. A joint meeting has been arranged with landowners regarding the sewerage problem, Cllr Byers was invited to join the meeting. Longford PC's wildflower area was featured in the Tewkesbury Borough News.

7. Planning

a) There were no planning applications to consider.

8. Highways

- a) There was no update from the Road Safety Working Group. Cllr Harris noted that some section 106 monies has been identified for keeping the roadside hedges clear on the road between Longford and Twigworth.
- **9.** Council discussed "Future proofing" of the Council's projects to ensure continuity. Council will set aside an amount of budget amount annually for an earmarked reserve for future maintenance and will also actively seek to engage with younger generations and through local sports groups to encourage involvement with the orchard and wildflower area projects; this has been included in the Biodiversity action plan.

10.	To	receive	reports	from	representatives	for	inform	ation	only:
ıv.		I C C C I V C	I CDOI LO	11 0111	I CDI COCIILALI VCO	101		auvii	OIIIV.

_	
J	Allotments: water taps have been switched off for the winter.
	Finance: Cllr Meek will undertake a review of the accounts.
Ĵ	Personnel: Cllr Doherty and Cllr Young will arrange the Clerk's annual appraisal. It was
	noted that the parish office will be closed for 3 weeks over Christmas; the out of office
	messages will direct callers / emails to the Chair and Vice Chair. Action: Clerk.
J	Village Hall: Cllr Byers now holds the parish council's key for the village hall. Cllr
	Doherty gave an update from the latest village hall committee meeting. The village hal
	bins have insufficient capacity and they may decide to padlock the bins to prevent
	misuse. The village hall committee were invited to contact Cllr Hands regarding the
	matter.
J	<u>Playing Field</u> : a plaque had been installed on a playing field bench without permission.
	It was agreed to laminate a notice to attach to the bench advising of removal of the

plaque after 14 days and inviting the family to get in contact with the council. A follow-up post on social media will be published if required. **Action: Cllr Meeks / Cllr Byers.**

Next Meeting to be held on 6th February 2024 at 7.00pm (no meeting in January).

Meeting closed at 8.20pm.

Signed	105	Date	

Bank Account Reconciled Statement

Lloyds Current

Statement Number 22 Bank Statement No. 22

Statement Opening Balance £60,761.34 Opening Date 01/11/23

Statement Closing Balance £57,324.14 Closing Date 30/11/23

True/ Cashbook Closing £57,324.14

Balance

Date	Cheque/ Ref.	Supplier/ Customer	Debit (£)	Credit (£)	Balance (£)
01/11/23	DD231101WP	WaterPlus	77.83	0.00	60,683.51
07/11/23	BACS231107EIT	Edge IT Systems Ltd	82.80	0.00	60,600.71
07/11/23	BACS231107GC	Glebe Contractors	1,076.29	0.00	59,524.42
07/11/23	BACS231107HS	Hanman Split Ltd	506.94	0.00	59,017.48
07/11/23	BACS231107RH	Redhand	320.11	0.00	58,697.37
07/11/23	BACS231107RM	Royal Mail Group Ltd	396.00	0.00	58,301.37
13/11/23	DC231113FH	Fasthosts Internet Ltd	12.00	0.00	58,289.37
14/11/23	DC231114GG	GiffGaff	6.00	0.00	58,283.37
15/11/23	DC231115Apple	Apple Distribution International Ltd	369.00	0.00	57,914.37
16/11/23	DC231116FH	Fasthosts Internet Ltd	42.00	0.00	57,872.37
19/11/23	DC231119Mc	McAfee	109.99	0.00	57,762.38
21/11/23	DC231121Amazon	Amazon	23.99	0.00	57,738.39
24/11/23	DC231124Wickes	Wickes	46.80	0.00	57,691.59
24/11/23	DC231127BQ	BandQ	6.40	0.00	57,685.19
30/11/23	BACS231130JS	Salaries	361.05	0.00	57,324.14

Uncleared and unpresented effects

Total uncleared and unpresented 0.00 0.00

Total debits / credits 3437.2 0

Reconciled by Julie Shirley

Signed

Clerk / Responsible Financial Officer Chair

Date ____

Bank Account Reconciled Statement

Lloyds Current

Statement Number 23 Bank Statement No. 23

Statement Opening Balance £57,324.14 Opening Date 01/12/23

Statement Closing Balance £54,875.00 Closing Date 31/12/23

True/ Cashbook Closing £54,875.00

Balance

Date	Cheque/ Ref.	Supplier/ Customer	Debit (£)	Credit (£)	Balance (£)
01/12/23	DC231201Amazon	Amazon	6.99	0.00	57,317.15
01/12/23	DD231201WP	WaterPlus	72.53	0.00	57,244.62
05/12/23	DC231205GOT	Gloucestershire Orchard Trust	25.00	0.00	57,219.62
06/12/23	BACS231206BJU	BJ Unwin Forestry Consultancy Ltd	480.00	0.00	56,739.62
06/12/23	BACS231206EIT	Edge IT Systems Ltd	183.90	0.00	56,555.72
06/12/23	BACS231206RH	Redhand	1,056.00	0.00	55,499.72
13/12/23	DC231213FH	Fasthosts Internet Ltd	12.00	0.00	55,487.72
14/12/23	DC231214GG	GiffGaff	6.00	0.00	55,481.72
23/12/23	DD231227WP	WaterPlus	45.72	0.00	55,436.00
28/12/23	BACS231231JS	Salaries	561.00	0.00	54,875.00

Uncleared and unpresented effects

Total uncleared and unpresented 0.00 0.00

Total debits / credits 2449.14 0

Reconciled by Julie Shirley

Signed

Clerk / Responsible Financial Officer

Chair

Date

Financial Budget Comparison

Comparison between 01/04/23 and 31/12/23 inclusive. Includes due and unpaid transactions.

Excludes transactions with an invoice date prior to 01/04/23

		2023/24	Reserve Movements	Actual Net	Balance	2024/25
INCOME						
COUNCIL						
10	Precept	£31,740.00	£0.00	£31,740.00	£0.00	£31,530.00
20	Allotment Rents	£1,000.00	£0.00	£593.72	-£406.28	£1,000.00
30	Grants and other income	£300.00	£2,240.00	£11,333.60	£8,793.60	£300.00
99	VAT reclaims	£0.00	£0.00	£1,082.82	£1,082.82	£0.00
Total CO	UNCIL	£33,040.00	£2,240.00	£44,750.14	£9,470.14	£32,830.00
Total Inco	ome	£33,040.00	£2,240.00	£44,750.14	£9,470.14	£32,830.00
EXPEND	TURE					
COUNCIL	-					
100	Staff Costs	£6,500.00	£0.00	£5,068.60	£1,431.40	£7,315.00
110	Office admin / expenses	£2,700.00	£0.00	£2,132.90	£567.10	£2,700.00
120	Insurance	£500.00	£0.00	£507.40	-£7.40	£510.00
130	Donations	£500.00	£0.00	£100.00	£400.00	£300.00
140	Parks & Open Spaces	£7,000.00	£8,825.63	£17,622.59	-£1,796.96	£8,000.00
150	Allotments	£1,000.00	£225.00	£1,405.62	-£180.62	£1,100.00
160	Maintenance	£3,000.00	£0.00	£1,445.53	£1,554.47	£3,000.00
170	Training	£400.00	£0.00	£0.00	£400.00	£300.00
180	IT incl software	£1,000.00	£2,460.00	£4,112.06	-£652.06	£1,010.00
190	Newsletter, website, email	£300.00	£0.00	£0.00	£300.00	£150.00
200	New equipment	£0.00	£675.00	£689.98	-£14.98	£1,000.00
210	Projects	£2,000.00	£8,650.00	£8,905.32	£1,744.68	£7,445.00
999	VAT Payments	£0.00	£0.00	£0.00	£0.00	£0.00

Financial Budget Comparison

Comparison between 01/04/23 and 31/12/23 inclusive. Includes due and unpaid transactions.

Excludes transactions with an invoice date prior to 01/04/23

	2023/24	Reserve Movements	Actual Net	Balance	2024/25
Total COUNCIL	£24,900.00	£20,835.63	£41,990.00	£3,745.63	£32,830.00
Total Expenditure	£24,900.00	£20,835.63	£41,990.00	£3,745.63	£32,830.00
Total Income	£33,040.00	£2,240.00	£44,750.14	£9,470.14	£32,830.00
Total Expenditure	£24,900.00	£20,835.63	£41,990.00	£3,745.63	£32,830.00
Total Net Balance	£8,140.00	_	£2,760.14	£5,724.51	£0.00

LONGFORD PARISH COUNCIL – GROUND MAINTENANCE CONTRACT 2024

Grass cutting:

Longford Playing Field

- **1.** To mow the field and strim around obstacles (fencing, bins, wooden sleepers, benches etc), leaving all clippings in situ:
 - March (1 cut)
 - April to October (2 cuts per month)
 - November (1 cut)

Total 16 visits

2. Mown grass path through the community orchard (area near tree H12). 2 visits per month April to September (total 12 cuts).

Sivell Close: small area of grassland to be managed as a wildflower area:

- grass path around the permitter to be mown (cut and collect) to create a scallop shape and keep the growth clear of the neighbouring fences
- grass path through the wildflower area (cut and collect)
- 2 x visit per month April to October.

Total 14 visits

Whole area to be cut once late summer and cuttings to be left on the ground for 2 weeks to allow seeds to drop, then return to area and remove the cuttings.

Hedge cutting: twice per year - February and September

Playing Field - Hedges are identified as H2, H3, H4, H24, H27 on the plan.

- Playing field side: flail hedge cutter around the playing field twice per year February and September, including within the play area
- Sivell Close side of H3 & H4 cut top and side including removal of ivy and vegetation encroachment onto the pavement surface twice per year February and September
- Trim hedge back on Sivell Close pavement side once during June/July particularly any bramble strands growing into the path.
- Clear away all debris caused by work.





Cheltenham, Gloucester and Tewkesbury Strategic and Local Plan

Issues and Options Consultation:
Spatial options and key policy areas

December 2023 For Public Consultation

Consultation: Under Regulation 18 of the Town and Country Planning (Local Planning) (England) Regulations 2012

















A	bout this Consultation	2
1.	Introduction and context	5
2.	Strategic and Local Plan	8
3.	Draft Vision and Strategic Objectives	12
4.	Planning for climate change and nature recovery	17
5.	Planning for community and business	21
	New homes	21
	Jobs and the economy	26
	Retail and city / town centres	29
	Infrastructure	32
6.	Planning for sustainable development	33
	Scenario 1 Urban concentration	35
	Scenario 2: Urban extensions	37
	Scenario 3: Urban extensions, avoiding the Green Belt	39
	Scenario 4: New strategic settlement	41
	Scenario 5: Rural dispersal	44
	Scenario 6: Sustainable transport scenario	46
7.	Conclusions and next steps	50
0	Summary of augstions	E 1







About this Consultation

The Cheltenham, Gloucester and Tewkesbury area is home to around 350,000 people, roughly 180,000 of whom are either working or looking for work. The population of the area is growing; it is forecast that an additional 23,000 families will form and make the area their home over the next 20 years. Our area is also an attractive and desirable place for people to move to for lifestyle reasons. The area's strategic location on major road and rail corridors is also expected to assist in continued economic growth with some forecasts projecting a further 36,000 jobs could be created across Gloucestershire by 2041.

The population of the area is also ageing, partly because generally people are healthier and living longer, and younger people often move out of the area.

We have very significant demands and pressures. For example:

- Housing is becoming increasingly unaffordable for people both to rent and to buy with
 challenges and concerns around security of tenure. It is widely acknowledged that the nation
 is facing a housing crisis. In large part, this is due to a shortage in the number of new homes
 being built and the right type of housing to rent that is affordable or being able to buy at a
 price they can afford.
- Young people growing up will need jobs and may start families of their own, without
 necessarily wanting to move away from their roots. They will need somewhere to live, work
 and send their own children to school in a way that is affordable. In June 2023 the Office for
 National Statistics reported that the average UK house price was £288,000, well beyond the
 reach of many.
- The affordability of rural housing is a particular challenge with recent analysis by the National Housing Foundation reporting that social housing waiting lists grew by 31% in the three-year period up to 2022, compared with a 3% increase in urban areas.
- People in their middle years may be looking forward to a well-earned retirement and will
 expect to be able to live in homes and neighbourhoods which are suitable for their longterm needs.
- Older people may well need secure, supported forms of accommodation, whilst retaining as much independence as possible.
- People will rightly expect health, transport, education, retail and other essential services and facilities to be of a decent standard and at an affordable level and for services and facilities to keep pace with growth.
- Development needs will need to be met in a way which recognises that a significant amount of the SLP is an attractive rural area.
- Business leaders see our outstanding environment with easy access to a skilled workforce and good road and rail connections and want to locate in the area to invest in businesses and job creation in the area.
- Meanwhile, the agricultural sector continues to diversify in the face of acute structural and climate changes, whilst tourism and recreational demand has surged in many areas of the countryside, alongside other new opportunities for the rural economy.

In addition to the challenges posed by a growing/ageing population and a prosperous economy, other issues to think about are:

- Accessibility and Transport: From a global to a local level, people need to have greener
 choices available to them including how they travel to access jobs, schools, healthcare,
 shops and other services, and how they source energy to heat their homes and workplaces.
- Air Quality: New development may exacerbate air pollution issues. The main sources of air pollution come from road emissions with consequential adverse impacts on health and wellbeing.
- Biodiversity and Geodiversity: The conservation of biological and geological diversity
 (including a reversal of the current trend of biodiversity loss) and the protection and
 monitoring of endangered and vulnerable species and habitats. The government has
 introduced a mandatory requirement for 10% Biodiversity Net Gain (BNG) for all
 developments. There is a need to enhance water quality in watercourses in part to help
 improve the ecological status of rivers.
- Climate Change: People are concerned by the threats posed by climate change for example through increased flooding and, extremes of weather and risks to food security. There is a need to increase low-carbon and renewable energy generation and usage. There is a need to increase the quality and quantity of green infrastructure to provide different benefits including improved carbon storage, urban cooling, natural flood resilience/flood water storage. Green infrastructure can provide a more attractive environment to encourage active travel, as well as providing movement corridors for wildlife.
- Economy: With digital technology and changing social expectations, we are now shopping, working, travelling and spending leisure time in different ways to the past. This is shaping our town centres, employment patterns and how goods are delivered and making us need to rethink how services and infrastructure will need to be planned for.
- Historic Environment: There is a need to protect and enhance heritage assets and where possible reuse them to lessen the impact of development on the environment.
- Landscape and Townscape: There is a need to ensure that certain areas of particular importance are protected, which includes the Cotswold Area of Outstanding Natural Beauty (AONB), Sites of Special Scientific Interest (SSSI), Cotswold Beechwoods Special Area of Conservation (SAC), and Local Green Space. There are also more sensitive areas within townscapes that will need to be protected and enhanced.
- Natural resources: New development on greenfield land would be likely to result in irreversible loss of soil including the Best and Most Versatile agricultural land. New development and increased population would be likely to place pressure on water resources. There is a need to consider the potential impact on water quality.
- Population and Health: There will be increased pressure on health facilities. There are health inequalities, particularly in Gloucester City. There are various pockets of deprivation. There is also social isolation and loneliness amongst the wider population. It is important to support strong, vibrant and healthy communities.

Plan-making is central to delivering change. By way of example, this can be seen through the progress of the Golden Valley Development. Starting from a strategic allocation in the Gloucester, Cheltenham and Tewkesbury Joint Core Strategy in 2017, this scheme is now progressing on its planning journey to create a vibrant, pioneering Garden Community integrating hi-tech business, residential and leisure uses, and creating a destination of global significance. By understanding our economy and facilitating the jobs and skills for local people, we can build a resilient and sustainable long-term strategy for growth.

We should also be mindful that the population and development pressures will materialise whether we plan for it or not. But the cost of failing to prepare a plan would result in great uncertainty as to where and how development would take place. It would lead to unplanned development which would not occur in tandem with co-ordinated new infrastructure and would not enable a co-ordinated approach to climate change mitigation and nature recovery.

We must respond now by making long-term decisions over how our area should look and feel in the future. We need a plan. This consultation marks an important early step in preparing a Strategic and Local Plan – or 'SLP'. The SLP will apply to the whole area covering Cheltenham, Gloucester and Tewkesbury and will address the issues outlined above. The councils need your help in drawing up that Plan.

What is a Strategic and Local Plan and why do we need one?

Once agreed, the SLP will set out a vision for at least 15-20 years for our part of Gloucestershire to address exactly the sorts of complex growth needs described above. It's about making decisions now for a future which will give everyone the best possible chance to live healthy and prosperous lives in whatever way they may choose. It's equally important that we do this in ways which will not prevent future generations from also doing so.

The three councils are working together to draw up the Plan because, although we are separate councils with our own unique identities, the issues we are trying to address (things like housing needs, employment, environmental and climate change action), and the policies that will be needed to solve them, do not fit neatly to administrative boundaries. These are shared questions which will require shared answers.

Thinking about individual experiences, we may live in one area but go to work in another or we may spend leisure time in one area but access school or health services in another. Our Plan needs to recognise the complex ways in which people live their day-to-day lives.

So, we are working together to make sure we are being as effective as we can in making sure the needs of the existing population as well as the growth needs of future generations are met.

This consultation

This consultation explores some of the different issues and priorities the SLP needs to consider. There are five main sections, with a set of questions under each. In total there are 31 questions, but you don't have to answer them all, and just respond to those that you wish to. The full set of questions is provided at the end of this document.

As part of the consultation, the councils are holding a variety of different events, including in-person drop-in sessions and online workshops. Full details of the consultation, including dates and times of the events, and ways to respond, are available on the SLP website – strategiclocalplan.org.

1. Introduction and context

- 1.1 Since 2008, Cheltenham, Gloucester and Tewkesbury councils have worked together to produce a strategic plan covering their three areas. This resulted in the adoption of the Joint Core Strategy (JCS) in 2017, which provided a strategy for how the three areas would develop.
- 1.2 Major changes have happened since then including the effects of a global pandemic. that has touched our lives in many ways. As councils we recognise the climate change and ecological emergencies and understand that we have an active role to play in managing change that has these principles at its heart.
- 1.3 The three councils have sought to influence national planning policy, for example through responding to government consultations and lobbying by Councillors. In preparing the SLP, we anticipate change, but it is important that we build a plan that is flexible and able to adapt.

What's happened so far?

- 1.4 In the summer of 2023, the three councils agreed to produce a single plan rather than separate plans. The new approach to plan-making for the three local authorities was agreed through an update to their Local Development Schemes in July 2023. The new plan will be called the Cheltenham, Gloucester and Tewkesbury Strategic and Local Plan (SLP). Gloucestershire County Council has also joined the SLP as a partner.
- 1.5 The councils have worked with other councils in Gloucestershire to produce evidence to support the emerging plan. This includes information on how many new homes and jobs might be required in our area, and a review of issues and opportunities in our city and town centres.
- 1.6 Much more evidence gathering is either underway or will be produced later, including for example a new strategic flood risk assessment and a review of the Green Belt.
- 1.7 Following the adoption of the Joint Core Strategy in December 2017, the councils held a consultation in relation to the Joint Core Strategy Review in 2018/19. This Review is no longer progressing, being replaced by the SLP.

What is the purpose of this consultation?

- 1.8 Now that the new approach to plan-making has been agreed by the councils, we want to present what work has been completed so far and engage with you on some key matters to help further develop the principles and priorities that the Plan should cover. These are:
 - a) What should the Vision be for the SLP? (i.e., what will the area be like as a place to live by the end of the plan period?)
 - b) What Strategic Objectives are necessary to deliver the Vision?
 - c) What are the strategic, cross-boundary issues and opportunities where a shared policy approach is necessary or desirable?
 - d) What are the local issues and opportunities that each council should address in its own section?

- e) How much development is needed and are there any priority locations for growth?
- f) Are there areas where growth should not take place or where it would be unsustainable?
- g) How could development be delivered in a way that meets the Vision?
- h) How should the plan respond to climate change and ecological emergency?
- i) How should the plan ensure that Cheltenham, Gloucester and Tewkesbury thrive for our residents, businesses and visitors?

Responding to the consultation

- 1.9 This consultation has five main sections. At the end of each section there are a set of questions that you can respond to. You can answer as many or as few questions as you like.

 Details of how to respond are on the SLP website at strategiclocalplan.org.
- 1.10 This focused consultation will last for 8 weeks from January 2024. Dates will be confirmed shortly.
- 1.11 To raise awareness and encourage feedback, a series of in-person and online events have been organised where officers will be on hand to answer questions. Full details, along with details of how to respond to the consultation will be available on the SLP website in due course.
- 1.12 Following the close of the consultation, the councils will review all comments that are made and will summarise the main issues. These will be used to help shape the next stage of the SLP.

Working with other councils and stakeholders

- 1.13 Councils have a legal 'duty to co-operate' with other local authorities and other public bodies. This means we must engage constructively and on an ongoing basis to maximise the effectiveness of the Plan through seeking to agree strategic, cross boundary planning matters. The Gloucestershire district councils and county council have formalised this in preparing an agreement to a 'Gloucestershire Statement of Common Ground' (SoCG). This includes agreements on different issues such as climate change, the delivery of development needs, flood risk and transport and has been approved by all the councils.
- 1.14 At this early stage in the SLP process, conversations are ongoing on the various strategic planning matters and will continue as the plan progresses.

Sustainability Appraisal (incorporating Strategic Environmental Assessment) and Habitats Regulations Assessment

1.15 The SLP will be a plan to meet development needs in a way which achieves sustainable development, including addressing the causes of climate change, mitigating its effects and promoting nature recovery. The SLP will also include policies to safeguard against other environmental effects of development. All local plans are required to be informed throughout their preparation by a Sustainability Appraisal (SA) incorporating Strategic Environmental Assessment. A draft SA report has been prepared to inform this Regulation 18 stage, including evaluating the likely sustainability effects of the draft vision, objectives, and spatial options.

- 1.16 The emerging Plan is also required to be accompanied by a Habitats Regulations Assessment (HRA) to ensure adverse impacts on international habitats sites are avoided or, where this is not possible, effectively mitigated. A draft HRA has similarly been prepared to inform this consultation.
- 1.17 Both documents are available to view on the SLP website. This is an iterative process and future versions will inform decision making on the emerging Plan as the SLP progresses.

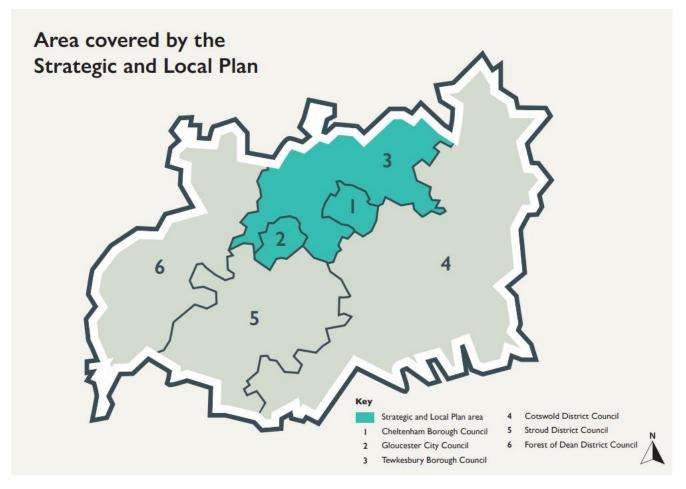
Planning reform

- 1.18 At the time this consultation is being undertaken, the Government is progressing various reforms to the planning system. If implemented, these will lead to significant change and will impact the way Plans are prepared, what they look like and how long they take to prepare.
- 1.19 However, at this stage of the process, the councils are exploring broad issues with the community and stakeholders, such as the plan timeframe, what it should address, how much development is needed and how could that be delivered sustainably. These will remain relevant to the Plan, regardless of the system within which it is prepared.
- 1.20 The councils are very aware that plans take a long time to prepare and there are many benefits of having an up to date, adopted plan. With that in mind, the councils are keen to progress the preparation of the SLP as quickly as possible. Key milestones are set out in the approved Local Development Schemes.

2. Strategic and Local Plan

2.1 The SLP will be a new plan that will cover the areas of Cheltenham Borough Council, Gloucester City Council and Tewkesbury Borough Council. The area covered by the SLP is shown in the map below:

Map showing area covered by the SLP:



- 2.2 It will be a document containing policies which are used in making decisions on planning applications. It will:
 - Set a clear vision, strategy and polices for how the area will grow, providing clarity for what development will and will not be acceptable.
 - Set out requirements for the delivery of new homes, jobs and infrastructure to meet the needs of the community and the local economy in a way that is sustainable and addresses our commitments to climate change.
 - Provide a framework for Neighbourhood Plans, which can be developed by communities.
- 2.3 Taken together, the SLP, along with Neighbourhood Plans (which are approved by local communities through a referendum process), the Waste Core Strategy and Minerals Local Plan (both prepared by Gloucestershire County Council), form the statutory 'Development Plan' for our area. The development plan comprises a number of different documents that set out planning policies, which are used to decide whether to approve planning applications

and that seek to ensure that the right type of development takes place. The proposed structure of the SLP is shown below.

Diagram showing the structure of the Cheltenham, Gloucester and Tewkesbury Strategic and Local Plan



2.4 It is intended that the SLP will provide strategic policies that cover the entirety of the council areas. The National Planning Policy Framework (NPPF) defines, at paragraph 20, what strategic policies should cover:

'Strategic policies should set out an overall strategy for the pattern, scale and design quality of places, and make sufficient provision for:

- (a) housing (including affordable housing), employment, retail, leisure and other commercial development;
- (b) infrastructure for transport, telecommunications, security, waste management, water supply, wastewater, flood risk and coastal change management, and the provision of minerals and energy (including heat);
- (c)community facilities (such as health, education and cultural infrastructure; and (d) conservation and enhancement of the natural, built and historic environment, including landscapes and green infrastructure, and planning measures to address climate change and adaptation.'

- 2.5 Strategic policies should look ahead at least 15 years from when a council adopts the plan but can look further ahead for larger scale developments as they will take longer to implement. They should not go into detailed issues. The SLP will then include separate sections that cover each local authority area only, providing 'locality policies' that address issues and opportunities specific to that area.
- 2.6 The approach taken in the currently adopted plans for Gloucester and Cheltenham councils is that the JCS provides all of the strategic policies, and the district plans provide locality policies. The Tewkesbury Borough Plan took a slightly different approach in providing both strategic and locality policies.
- 2.7 The SLP is an opportunity to reconsider which issues are of cross-boundary importance where a shared overarching policy approach would be necessary or desirable. Equally, it is an opportunity to identify matters which are only relevant to a specific council, community or neighbourhood. This will remove repetition and duplication and help with the useability of the Plan.
- 2.8 It is also necessary to consider what time frame the SLP should cover. As discussed above, the Government requires a plan to cover a period of at least 15 years from the point of adoption. Where the plan includes larger sites that will take longer to develop, the vision and policies can look further ahead to at least 30 years.
- 2.9 At this early stage, preferred development sites have not been identified; this is for a later stage in the process. Sites promoted to the councils to date including by landowners, agents and the wider community are presented in the background evidence. However, for the purposes of this consultation we are only exploring the overall merits of different broad locations where we might consider promoting development. Some sites are large enough to justify a longer period if they were to be chosen but the longer the timeframe of the Plan then the greater the need for infrastructure that will need to support them.
- 2.10 The current timetable for the SLP is for submission to the Secretary of State in April 2026. The Secretary of State will then appoint an independent Planning Inspector who will then examine the SLP. On this basis, the SLP would need to plan up to at least 2041. Once adopted, it is intended that the SLP will replace all policies in the JCS and district plans. It will then be necessary to review the SLP every five years.
- 2.11 It is also important to consider what the SLP will not cover. With plan making in the past, we have often extensively duplicated elements of planning policy that are set out in national planning policy. This can increase complexity and at times be confusing for users of the Plan. We will aim for the SLP to be focussed, remove duplication, and provide appropriate signposting.
- 2.12 As you review the following summaries of key issues and questions, we ask you to be focussed and succinct in your responses. This will aid drawing together the consultation response report as quickly as possible and will assist in identifying the main issues raised.

Questions

- 1. How far into the future should the Strategic and Local Plan cover?
- 2. Are there any strategic policy topics, not identified above (paragraph 2.4), which should also be considered?
- 3. What local policy topics are unique to only a council area, neighbourhood or community?

3. Draft Vision and Strategic Objectives

- 3.1 The SLP needs to provide a positive Vision for the development of the area; a framework for addressing housing needs and other economic, social and environmental priorities; and a platform for local people to shape their surroundings (NPPF, paragraph 15).
- 3.2 The Vision should be supported by Strategic Objectives, which set out the ways that it will be delivered. The Vision and Strategic Objectives provide the foundation on which the plan's strategy and policies are then based. A Vision should be bold and ambitious, but realistic, and set the approach for at least the next 15 years.
- 3.3 The adopted JCS and district plans provide the most recent Vision and Strategic Objectives for our area. These drew on the priorities of the councils and national planning policy at that time. Since then, the councils have reviewed and updated their priorities, for example through the preparation of new corporate strategies and plans. The Government's expectations and priorities for local plans has also changed, with the publication of a new NPPF. As a result, there are some new planning issues which the SLP will need to address, and which will shape the Vision and Strategic Objectives. The key issues are:
 - a) The need to address the causes and mitigate the effects of climate change.
 - b) The need for nature recovery.
 - c) Recognising and addressing the implications of an ageing population and improving health opportunities, while creating opportunities for young people to stay in our area rather than going outside of the area due to a lack of opportunities.
 - d) Ensuring the right amount of land for homes and employment is identified to meet needs across the timeframe of the Plan.
 - e) Providing the right types of employment land to meet the needs of modern urban and rural business and as a vehicle for inward investment.
 - f) Ensuring that people can access the right types and sizes of homes at an affordable price, including those with specialist housing needs such as travellers and people with disabilities.
 - g) Ensuring new homes and jobs are provided in locations where services and facilities, including community facilities, can be accessed by different types of transport, including public transport, walking and cycling.
 - h) Putting 'placemaking' at the heart of development and securing high quality design and respecting the character of our existing communities and the surrounding landscape.
 - i) Managing town, city and other centres in a way which responds to changing shopping and leisure habits, including in the rural area.
 - j) Identifying and facilitating infrastructure needed to support development, including (but not limited to) education; transport, e.g. mass rapid transit routes; health; e.g. GP surgeries; green infrastructure, and digital infrastructure, that are needed to support growth and our communities.
 - k) Ensuring the SLP's proposals are viable and deliverable.
- 3.4 Considering these issues, a review of the existing Vision and Strategic Objectives has been undertaken and a new draft provided below for comment. Many of the elements of the existing Vision and Strategic Objectives remain valid. For example, the need to deliver the right amount and type of new homes and jobs and ensuring that developments occur in sustainable locations.

3.5 However, some elements need updating or there is a need to reflect a new or stronger priority. This includes for example the need to address the implications of climate change, with each council making strong commitments over the coming years and importantly, through the SLP.

Draft Vision

By 2041, and beyond for larger scale developments, the Cheltenham, Gloucester and Tewkesbury area will have harnessed the opportunities of green growth to create thriving, beautiful, energy efficient, resilient and healthy places. Growth will have afforded the highest possible quality of life for all in a manner which achieves carbon reductions and addresses the causes and effects of climate change.

Investment in training, skills and development will have attracted and retained a younger workforce and provided new premises and flexible workspaces to support a flourishing circular economy in both urban and rural areas. Inward investment, innovation and growth in key sectors including, amongst others, cyber and digital-tech, food/agri-tech, advanced engineering and tourism will have been fostered.

People's housing needs will have been met through the provision of sustainable, high-quality market, affordable and other specialist homes set in beautiful, safe places and conforming to sustainable standards of design and construction. The focus will have been on making best possible use of brownfield sites in built up areas and large-scale, comprehensively planned new development to ensure our valuable green spaces and highest quality farmland are preserved. The vital role of the area's city centre, town centres and high streets will have been improved through careful management of development and land uses.

Growth in sustainable locations will have enabled the provision of healthy, accessible and walkable neighbourhoods, the promotion of active travel and sustainable travel, and provision of new transport systems that work for local people.

Growth will have been supported by the provision of a range of essential digital, transport, community and other infrastructure. Equally, alongside conserving the area's special landscapes and its attractiveness as a place to visit, a network of interconnected green spaces and waterways will have secured a high-quality environment for people and nature. Together with necessary retention and management of existing sports and leisure facilities, this will have unlocked opportunities for healthy lifestyles, inclusive access to sport and recreation, active flood risk management and improvements to biodiversity.

The area's thriving cultural offer will have flourished, and its rich diversity of heritage assets preserved through carefully considered developments and enhancements.

Draft Strategic Objectives

Meeting the challenges of climate change

- 1. Ensure that growth contributes to decarbonisation through reduced reliance on fossil fuels and achievement of biodiversity net gain; and the delivery of zero and low carbon development that is resilient and adaptable to climate change incorporating measures to aid urban cooling and biodiversity such as green walls and tree planting.
- 2. Ensuring growth takes place in sustainable locations that minimise the need to travel and provide genuine sustainable transport and active travel options.
- 3. Making the most effective use of previously developed land, including higher density development in city and town centres and other locations well served by public transport.
- 4. Ensure development effectively integrates with existing development, and/or is a self-contained development that provides shops, services, facilities through walking, cycling or public transport.
- 5. Delivers low and zero carbon energy development, making the most effective use of renewable energy opportunities, both in new developments and off-site energy generation.
- 6. Ensure development is located in areas that are not liable to flooding, considering the implications of climate change, making effective use of sustainable drainage systems and natural flood management techniques. Ensure that existing infrastructure is adequately protected from the threat of flooding, and that existing flood defences and protected and enhanced.
- 7. Ensure development incorporates measures to reduce waste.
- 8. Ensure people can make carbon friendly choices at home by providing easy to use cycle storage, covered space to dry washing outside, space to grow food and compost.

Building strong, competitive and sustainable urban and rural economies

- 1. Providing the right conditions and sufficient land in the right locations to support existing and new businesses and deliver the 'green growth'.
- 2. Improve the area's economic resilience, supporting a highly skilled workforce, skills and educational development attainment. Providing the right environment for business start-ups, entrepreneurship, and the improvement and expansion of education and training facilities to develop the skills employers need.
- 3. Supporting the needs of agricultural businesses, encouraging farm diversification, the development of small rural business units, the conversion of existing buildings for rural business use, appropriate expansion of existing businesses.
- 4. Supporting effective home working through provision of housing with adequate space and services.
- 5. Developing the area's role as a tourist destination, building on the unique and varied cultural offer that already exists.
- 6. Ensuring access to high speed, reliable full-fibre broadband connectivity in both urban and rural areas.

Ensuring strong and vibrant city and town centres

- Ensuring a network of city and town centres that meet the needs of communities, including supporting cultural uses and events, and that are able to respond and evolve as the role and function of centres changes.
- 2. Support the provision of a wide range of different uses appropriate to city and town centres, including new homes, to create activity at different times of the day and build an active city and town centre community.
- 3. To draw on the uniqueness of the different centres in planning for their future.

Delivering a wide choice of homes that meet the needs of our communities

- 1. Delivering sufficient new homes in the right places to meet the needs of our communities, including market and affordable, specialist homes (e.g. older persons), Gypsy, Travellers and Travelling Showpeople and those wishing to build their own homes (self and custom build homes).
- 2. Delivering housing of the right size, type and tenure to crate mixed and balanced communities, in sustainable locations and with good access to shops, services and facilities.

Delivering well designed, beautiful and safe places

- 1. Supporting the creation of high quality, beautiful and sustainable buildings and places through good design.
- 2. Ensuring that new development is integrated well with existing communities and providing well-located infrastructure which meets the needs of communities;
- 3. Creating a strong sense of place through high quality and inclusive design that respects and enhances local distinctiveness.

Prioritising sustainable transport and active travel

- 1. Reducing the need to travel by creating real options for healthy, accessible and walkable neighbourhoods where key services are available without the need to use motorised transport;
- 2. Promoting the use of sustainable travel modes by improving existing and providing new frequent public transport links and safe walking and cycling routes in all new developments;
- 3. Reducing reliance on the private vehicle by improving access to services in rural and urban areas through new development, improved integrated transport links and supporting local and community led transport initiatives in the Local Transport Plan;
- 4. Creating a genuine choice between different modes of transport by integrating new development with existing networks and enhancing these wherever possible.

Making as much use as possible of brownfield land and conserving and enhancing the natural and historic environments

- 1. Protecting and enhancing the area's unique historic and cultural environment, archaeological heritage and geological assets whilst enabling appropriate development that facilitates the cross-cutting objectives of sustainable development;
- 2. Conserving, managing and enhancing the area's unique natural environment and biodiversity, including its waterways, Sites of Special Scientific Interest (SSSI), the

- Cotswolds National Landscape, and areas of landscape and biodiversity importance, and maximising the opportunities to use land to manage flood water;
- 3. Ensuring developments support green infrastructure and improve existing green infrastructure within urban and rural areas to provide movement corridors for people and wildlife.

Promoting healthy and resilient communities

- 1. Delivering new developments that are supported by the necessary social and community infrastructure, including schools, open space, playing fields, community facilities and green and blue infrastructure and promote community cohesion.
- 2. Supporting and safeguarding village shops that serve the everyday needs of local communities.
- 3. Delivering new developments that are fully integrated into the green infrastructure network to allow people access to nature and green spaces to maximise wellbeing and active travel opportunities.
- 4. Ensure new developments create high quality living environments and prioritise health and mental wellbeing.
- 5. Ensure that all homes have useable functioning amenity space that allows residents the opportunity to live, work and relax outside.

Questions

- 4. Do you agree with the draft Vision?
 - a. If not, what changes would you like to see?
- 5. Do you agree with the draft Strategic Objectives?
 - a. If not, what changes would you like to see?

4. Planning for climate change and nature recovery

- 4.1 The SLP will need to support the transition to a low carbon future and help to shape places in ways that contribute to radical reductions in greenhouse gas emissions, minimise vulnerability and improve resilience to the impacts. It will also need to respond to a significant decline in biodiversity over many decades, protect important habits and support nature to recover.
- 4.2 The proposed Vision and Objectives set out that the SLP should meet the challenges of climate change, deliver green growth, prioritise sustainable and active travel, make as much use of brownfield land as possible, ensure nature can recover, and promote healthy and resilient communities.
- 4.3 This would mean ensuring:
 - Development is located in the most sustainable locations.
 - New homes and buildings are of high quality, low and zero carbon, and energy efficient whilst creating and storing their own energy.
 - Providing secure and local energy supplies; making the places people live and work rich in wildlife and close to valuable natural spaces.
 - Making it easier for people to move around in healthy ways to access services close to their homes without relying heavily on the private car.
 - Protecting people and infrastructure from flooding.
 - Encouraging the reuse of existing resources, including the conversion of existing buildings.
 - Supporting renewable and low carbon energy and associated infrastructure.
 - Supporting measures to promote conservation, restoration and enhancement of priority habitats, protect and support the recovery of priority species, and support biodiversity improvements.

Issues

- 4.4 Scientists have widely reported that the UK's first 40°c day, in summer 2022, was the clearest indication yet that climate change has arrived in England. The Government advisory body, The Climate Change Committee has noted increases in heat related deaths and the disruption to infrastructure climate change is causing in the UK, and that its impacts will intensify in coming decades.
- 4.5 The UK Government and each of the SLP councils have declared a climate change emergency. In the face of this emergency, the councils have committed to become net zero (achieving a balance between the carbon emitted into the atmosphere, and the carbon removed from it) by 2045 at the latest. There are clear objectives and national targets in place to limit global temperature rise to 1.5. The UK has legally pledged to reduce economywide greenhouse gas emissions by at least 68% by 2030, and a 78% decrease in all emissions by 2035.
- 4.6 There is also a recognition that there has been a significant decline in living organisms over many decades, including animals, insects, plants, bacteria and fungi. The 'State of Nature' report from 2019 suggests there has been a 13% decline in the abundance of wildlife in the

- UK since the 1970s. It is essential that this decline is reversed, and measures are put in place to address this.
- 4.7 Certain habitats are also protected by law, for example Special Areas of Conservation (SAC), Special Protection Areas (SPA) and sites designated under the Ramsar Convention (Ramsar sites). They are protected by law because of their international importance. This includes, amongst others, the Cotswold Beechwoods SAC (located in Stroud District Council's area) and the Severn Estuary SPA and Ramsar site (located in the Forest of Dean District Council's area).

Policy framework

- 4.8 Councils are bound by a legal duty, to ensure that, taken as whole, planning policies contribute to the mitigation of, and adaptation to, climate change. The NPPF requires a similar proactive approach, stating that new development should be planned for in ways that help to reduce greenhouse gas emissions and provide a positive strategy for renewable and low carbon energy and heat.
- 4.9 It further requires that 'all plans should promote a sustainable pattern of development that seeks to: meet the development needs of their area; align growth and infrastructure; improve the environment; mitigate climate change (including by making effective use of land in urban areas) and adapt to its effects.'
- 4.10 We know that climate change is bringing wetter winters and hotter, drier summers. It is important that the growth required to support our increasing population does not harm to the climate or the natural environment.
- 4.11 In terms of biodiversity, the Environment Act 2021 introduced a mandatory requirement for 10% 'Biodiversity Net Gain' (BNG), which comes into force in January 2024. This means that through development, the natural environment will be left in a measurably better state than it was beforehand. If possible, this should happen onsite; if justified, it can occur offsite.
- 4.12 The NPPF requires Plans to identify, map and safeguard components of local wildlife-rich habitats and wider ecological networks. Local plans should promote the conservation, restoration and enhancement of priority habitats, ecological networks and the protection and recovery of priority species. Plans should also identify and pursue opportunities for securing BNG.
- 4.13 It will be necessary to assess the likely impact on internationally protected sites, arising from growth, e.g. through more people living nearby, and worsening air quality.

The role of a local plan

- 4.14 The SLP will need to take a proactive approach to mitigating and adapting to climate change, and supporting nature protection and recovery in a way that creates better and more equitable lives for the people of Gloucestershire. There are many areas where plan making can take action. These can be summarised as:
 - Built environment buildings, streets and hard landscaping such as public squares and car parks. The places where we live, work, access shops and services, what those places look like, where they are located, and how they function and are heated and cooled.

- Natural environment Landscaping, open spaces, gardens, trees, woodland, hedgerows, plants and animals and their habitats, soil, ponds, streams, rivers and canals, and the flood plain.
- Movement how we get around between places by supporting delivery of public transport, pedestrian and cycle links.
- Renewable energy energy from sources that do not deplete (such as the sun, wind, geothermal, tidal) to heat, cool and run the built environment without creating harm to the natural environment.
- 4.15 The table below outlines some of the policy actions within each of the above categories that we might consider through the SLP.

Climate Change					
Built	Natural	Natural Movement			
Environment	Environment	Movement	Energy		
Energy efficient homes, practical homes, the right location, layout, density, amenity space, design, materials, waste, allotments, air pollution, reuse, retrofit schemes, heating and cooling, insulation.	Flooding, sustainable urban drainage, green infrastructure, biodiversity (plants and animals), protecting soil, beautiful places, shading, sustainable urban drainage, agricultural land and food security, open space, management of waste and pollution, creation of carbon sinks through tree planting and	Sustainable transport, active travel, choice, proximity of jobs, shops and services, low emission vehicles, e-bikes, cycling and walking.	Homes and businesses generating their own power, making the most of wind and solar opportunities, air source heat pumps, ground source heat pumps, phasing out gas, decentralised, combined district heating.		

- 4.16 While the focus of this element of the consultation is to engage people on the ways in which the SLP can respond to climate change, consultants working on behalf of the councils have prepared a Renewable Energy Study. This looks at locations across the SLP area that could be suitable for different forms of renewable energy, such as wind and solar. The study can be accessed via the SLP website. A later study will focus on opportunities, including those that could be delivered through site allocations.
- 4.17 For nature recovery, there is an opportunity for the SLP to consider going beyond the minimum 10% improvement in biodiversity required by the Environment Act. However, this would be an additional cost to developers, and it is important to be mindful of viability, which is a challenge in parts of the SLP area.
- 4.18 Where BNG is to be delivered offsite, the councils would like this to happen in a coordinated way that benefits the SLP areas and Gloucestershire more widely. The councils would like to

- explore, through this consultation, if there are any site opportunities for BNG that the councils should consider.
- 4.19 With internationally protected sites, as discussed earlier it will be necessary for the SLP to assess the likely impact on those sites resulting from development, and to ensure that negative impacts are mitigated. The approach taken at present for most developments where there would be an impact, is for either the impact to be addressed on-site, or for a payment to mitigate elsewhere. That is used to:
 - a) Provide measures on site (for example this could be a warden, new signs or paths), and
 - b) Deliver alternative sites, known as 'Suitable Alternative Natural Greenspace' (SANG), that are attractive to use and provide a genuine alternative for people to use, reducing pressure on the protected site.
- 4.20 To support this consultation, independent consultants have prepared a Habitats Regulations Assessment, which is available to view on the SLP website.
- 4.21 Through this consultation, the councils would like to explore whether there are sites that should be considered as opportunities for environmental purposes through the SLP. This includes wildlife / biodiversity net gain and SANG, as well as recreation, flood risk mitigation, cooling and shading, carbon storage and food production.

Questions

- 6. In what ways do you consider the Strategic and Local Plan can most effectively address the impacts of climate change?
- 7. What measures and standards should the Strategic and Local Plan introduce in respect of the:
 - a. Construction and operation of new buildings?
 - b. Retention and reuse of existing buildings?
- 8. Should the Strategic and Local Plan require more than the mandatory minimum 10% Biodiversity Net Gain through development?
- 9. Are you aware of any land that could be identified for environmental purposes, such as wildlife / biodiversity net gain, recreation, flood risk mitigation, cooling and shading, carbon storage and food production?
- 10. Which key services and facilities do you think are most important to be provided within easy reach of developments?
- 11. Should we allocate sites in the SLP specifically for renewable energy generation or storage?
 - a. If so, what forms of renewable energy would be appropriate and in which locations?

5. Planning for community and business

- A key part of good planning is ensuring that those who live in the area now and those who may in the future have a home that meets their needs. Whether that be an older household wishing to downsize; a young professional wishing to move out of their parents' home; or a growing family needing more space.
- 5.2 The planning system has an important role in addressing housing pressures and particularly the affordability of housing. This chapter explores how the SLP could help to deliver the right homes in the places where they are needed.

New homes

What type of new homes might be needed?

- 5.3 It is important to understand the types, sizes and tenures of homes that will be required to meet different needs.
- 5.4 National planning policy makes clear that the need for affordable housing, families with children, older people, students, people with disabilities, service families, travellers, people who rent homes and those wishing to build their own homes should be provided for in local plans (This is not an exhaustive list, and it could also consider community-led housing, cohousing, and 'tiny homes'.
- 5.5 The council's existing Local Housing Needs Assessment (2020) provides a snapshot of the range of housing needs required in our area. This will be updating later in the SLP process to ensure it is up-to-date. In the meantime, we would like to hear your views as to what forms of accommodation you think we should plan for in the SLP.

Affordable housing

- 5.6 Housing is becoming increasingly unaffordable for people, both to rent and to buy, and there are challenges and concerns around security of tenure. It is widely acknowledged that the country is facing significant housing challenges.
- 5.7 Today's young people will soon be looking for jobs and starting families of their own, without necessarily wanting to move away from their roots. They will need somewhere to live, work and send their own children to school in a way that if affordable. In June 2023 the Office for National Statistics reported that the average UK house price was £288,000, well beyond the reach of many.
- 5.8 The affordability of rural housing is a particular challenge with recent analysis by the National Housing Foundation reporting that social housing waiting lists grew by 31% in the three-year period up to 2022, compared with a 3% increase in urban areas.

Housing for older and disabled people

- 5.9 The SLP will need to ensure that the needs for housing for older and disabled people are addressed. National planning guidance sets out advice on the different types of specialist housing designed to meet the diverse needs of older people, which can include:
 - Age-restricted market housing.
 - Retirement living or sheltered housing.

- Extra care housing or housing-with-care.
- Residential care homes and nursing homes.
- 5.10 Other models of housing include co-housing, which are created and run by residents, allowing people to live with others with similar needs and desires.
- 5.11 The SLP will similarly need to consider the need for accessible and adaptable housing to enable disabled people to live more independently and safely, with greater choice and control over their lives.

Student accommodation

- 5.12 Within our area there are three further education establishments: the University of Gloucestershire, the University of the West of England and Gloucestershire Royal Hospital. Outside of the area, but in close proximity, is Hartpury University and College. There have been recent investments, for example the conversion of the former Debenhams building in Gloucester City Centre as a new campus for the University of Gloucestershire. This is due to open in September 2024 and once fully open, will provide brand new teaching facilities for 4,500 students. To support the growing student population there have also been significant new student accommodation developments, including Pitville student village in Cheltenham and Blackfriars in Gloucester.
- 5.13 Through the SLP, it's important to support the delivery of new student accommodation to meet the needs of the growing universities and further education establishments. However, this form of accommodation tends to be used by students in their first year, with private sector housing used for later years. This can cause problems with the loss of family housing to student lets and issues arising from the loss of character of an area.

Traveller communities

5.14 The accommodation needs for Gypsies, Traveller and Travelling Showpeople is an area where specific evidence is required under Government policies, and so this is addressed in the section below.

How many new homes?

- 5.15 In deciding how many new homes will be needed, the Government provides councils with a starting point based on a formula known as the 'standard method'. This uses various inputs to determine a minimum average annual need for new homes, including average population (household) growth and the affordability of housing in the council area. It is updated periodically to reflect changes.
- 5.16 The most recent evidence produced collectively by the Gloucestershire councils is the Gloucestershire Local Housing Needs Assessment (2020). This reflected the standard method figure applicable at the time. These have since changed, and the current figures are set out in the table below.

Table showing current annual local housing need for each Council (based on standard method).

Council area	Annual need for new homes	20 year need for new homes
Cheltenham Borough	547	10,940
Gloucester City	681	13,620
Tewkesbury Borough	557	11,140
Total	1,785	35,700

- 5.17 National planning policy makes clear that alternative approaches to the standard method, in deciding the number of homes needed, may be used where there are exceptional circumstances to do so, and where it reflects current and future demographic trends and market signals.
- 5.18 The councils therefore need to consider whether there is any exceptional circumstance for calculating local housing needs using a method other than the standard method, which may result in a need for more, or fewer homes. An example may be where an area has such significant plans for economic growth that would attract more people to its area, requiring more homes. Although our current evidence exploring economic growth forecasts and their relationship to the need for new homes have concluded there is currently no justification for amending the needs figures, this evidence is required to be kept under review.
- 5.19 However, that the housing need figure is only the first step in deciding how many homes should actually be planned for; this is known as the 'housing requirement'. The housing requirement will need to be determined based on an understanding of individual site constraints and opportunities.
- 5.20 It is important to note that the sites allocated for development in the JCS, district plans, and other sites with planning permission will deliver new homes in the new timeframe for the Plan (the JCS and district plans covering up to 2031). This includes large sites that have planning permission and are delivering new homes at Twigworth, Innsworth, Brockworth and Churchdown. A large number of homes required are therefore already accounted for.

Questions

- 12. Should the Strategic and Local Plan use the local annual housing need calculation from the Standard Method?
 - a. If no, please set out what you consider the councils should use instead.
- 13. Are there any constraints or other reasons why the number of houses to be actually planned for in the Strategic and Local Plan should differ from calculated needs?
- 14. Are there any specific types, sizes or tenures of housing that the SLP should require for particular groups in the community?
 - a. If so, please explain further.

Traveller Communities

5.21 Councils need to assess the need for new homes for all communities, including traveller communities. This includes Gypsies, Roma, Travellers, Travelling Showpeople and boat dwellers. The Gloucestershire councils have recently completed a new assessment of the need for traveller sites in Gloucestershire and the results are set out below. Full details are available in the Gloucestershire Gypsy, Traveller and Travelling Showpeople Accommodation Assessment.

Table showing the need for Travelling Showpeople plots.

Travelling Showpeople need					
Council area	2021 - 26	2026 - 31	2031 - 36	2023 - 41	Total
Cheltenham Borough	0	0	0	0	0
Gloucester City	14	4	5	5	28
Tewkesbury Borough	10	3	3	4	20
Total	24	8	8	9	48

Table showing the need for Gypsy/Travellers pitches.

Gypsy and Traveller need					
Council area	2021 - 26	2026 - 31	2031 - 36	2023 - 41	Total
Cheltenham Borough	6	1	1	1	9
Gloucester City	28	2	3	3	36
Tewkesbury Borough	29	21	22	24	96
Total	63	24	26	28	141

Table showing the need for Boat Dwellers.

Boat dwellers need					
	2021 - 26	2026 - 31	2031 - 36	2023 - 41	Total
Gloucestershire	50	1	1	1	53

- 5.22 There is also the need to consider the needs of traveller communities travelling through the area, that need somewhere to stop overnight or perhaps for a few days. These could be formal 'transit' sites, or more informal approaches where suitable land is identified.
- 5.23 At this stage we are considering how we can meet the needs of the traveller community. Between August and October 2023, a 'call for sites' was held by councils across Gloucestershire. This is where any person or organisation can submit a site, which will then be assessed to see if it is suitable and could be delivered for the community. As part of this process, the councils notified many public bodies and other organisations, and met directly with some, to encourage the submission of as many sites as possible. A background document, setting out the methodology, process and results is available to download from the SLP website.
- 5.24 This isn't the end of the process. The councils are always happy to receive any sites for further consideration outside a formal 'call for sites', including through this consultation.

 Detail of how to submit a site is provided on the SLP website, or feel free to get in touch with one of the councils to discuss further.
- 5.25 The 'call for sites' has potentially resulted in sufficient sites being submitted to meet the needs for permanent moorings for the boat dweller community. However, for other traveller communities there is still a need for more sites. We therefore need to think about other opportunities that could be available.
- 5.26 At the time of writing, we are considering whether certain existing sites could be used more effectively i.e. can more pitches or plots be accommodated on them. Another option to consider is requiring pitches and plots on large (strategic) allocations in the SLP, as part of a wider mix of development, such as bricks and mortar housing, offices and industrial buildings. This has been used successfully elsewhere in the country.
- 5.27 We would like to explore through this consultation your views on these options and whether there are any other options to delivering for the traveller community that should be considered.
- 5.28 In identifying sites for the traveller community in the SLP, we need to make sure they meet the needs of the different communities and are in the right location. Again, we'd like to explore this further through this consultation.

- 15. Should sites for traveller communities be provided as part of large developments for housing and/or employment?
- 16. Are there any other ways that sites for traveller communities could be met in our area?
- 17. What site characteristics and locations would be most suitable for different traveller communities?

Jobs and the economy

- 5.29 One of the roles of the SLP will be to establish the right level of employment growth and ensure that the right type of employment land is provided in the right sorts of locations for business wishing to invest, expand and adapt.
- 5.30 The need for 'employment land' includes offices, industrial estates, warehousing and distribution. Unlike the need for new homes, the Government doesn't give councils a starting point. To explore the existing state of the economy of the area and how it may grow in the future, the councils in Gloucestershire worked together on a 'Gloucestershire Economic Needs Assessment' (GENA) (2020), which provides a high-level assessment of the Gloucestershire economy. The GENA looked at different economic forecasts and provides an indicative range of employment needs for different types of employment.

Table showing Employment Land Needs by Local Authority, 2021-2041

	Use Class B1a/b* (Offices and Research and development)		Use Class B1c (Light industry) / B2 (general industry) /B8 (Storage and Distribution) *		
Source	Labour Supply Growth (hectares)	Labour Demand Growth 1 (hectares)	Labour Supply Growth (hectares)	Labour Demand Growth 1 (hectares)	
Cheltenham	22.9	26.2	15.4	17.6	
Gloucester	31.1	33.7	19.2	19.9	
Tewkesbury	20.7	23.0	63.1	75.5	
JCS Area (Cheltenham, Gloucester and Tewkesbury)	74.7	82.9	97.7	113.0	

^{*}All buildings fall under a Planning Use Class. As there have been changes to the different types of Use Classes, this will need to be considered through any new evidence.

- 5.31 The labour demand scenarios consider the level of land needed to support employment growth, based on different job forecasts for different sectors. The labour supply scenarios are based on population growth and has historically been used to estimate how much employment land is needed.
- 5.32 It is acknowledged that the evidence in the GENA was prepared at a time when the implications of Brexit and Covid-19 were not fully known, and it in intended this evidence will be reviewed later in the SLP process. There will also be a need to take account of changing working practices, particularly since Covid-19 with more people working from home or hybrid working, and increased online shopping, whilst recognising that there will still be a need for business premises of the right quality in the right locations. Any evidence will need to take account of 'market signals', which includes what changes in skills are likely to be needed; how many people will there be to take up jobs; and whether existing

- employment land meets the needs of existing businesses or people looking to set up businesses in the area.
- 5.33 It will be important to ensure that rural communities are also able to make the most of economic growth. Whilst agriculture remains important, the rural economy is increasingly diversifying. Tourism and recreation have grown strongly, particularly in response to the Covid pandemic. Equally, however, the composition of urban and rural economies has become more closely aligned over time and there may be opportunities for sectors such as manufacturing, technological, creative and other commercial employment in the countryside.
- 5.34 The emerging Gloucestershire Economic Strategy being produced by Gloucestershire County Council and the GFirst Local Enterprise Partnership (LEP) is due for approval in early 2024. The Strategy will include an updated long-term vision for the county, focussing on creating improved employment opportunities whilst achieving the county transition to a low carbon economy.
- 5.35 The emerging Strategy identifies four key propositions to support delivery of the vision.
 - 1. Sustainable Growth which supports a strategic approach to planning and delivery of new housing and employment sites to ensure that new growth proposals are at a sufficient in scale to support carbon net-zero targets while ensuring that all supporting infrastructure is financially viable, so it is delivered in the right place and at the right time.
 - 2. Inward Investment which builds on supporting Gloucestershire's reputation as a welcoming and supportive environment for businesses from the UK and abroad to invest, fostering innovation, creating jobs, and promoting prosperity across the county.
 - 3. Skills and Employment which seeks to ensure that every resident has the opportunity to grow their skills and make the most of job opportunities in a diverse and flourishing economy.
 - 4. Business Support which provides an offer to enable businesses of all sizes and types to innovate, create jobs, and positively contribute to the transition to a low carbon economy.
- 5.36 The SLP will help to deliver the vision in the emerging Economic Strategy, including green growth. Currently, the M5 corridor is a magnet for employment growth, as acknowledged in the Local Transport Plan. This is because businesses, their supply chains, workers and consumers collectively depend upon a good quality highway network to move goods, for delivery services, travel to work and other service facilities. However, the Local Transport Plan also acknowledges that the M5 motorway junctions are subject to significant demand which result in congestion, delay and at times safety concerns because of queuing. It therefore concludes that the continued functioning of the M5 as a reliable and fast link providing regional connectivity can only be ensured with a transport strategy that will also see a significant shift in demand away from the M5 to the Birmingham to Bristol rail link that runs in parallel. The same is true for the east-west connectivity provided by the A40 which is also paralleled by a rail line.
- 5.37 There will be various exciting developments taking shape over the coming years, including the National Innovation Centre in Cheltenham, capitalising on the presence of GCHQ (Government Communications Headquarters) as part of the Golden Valley development. Cheltenham has recently been recognised as an innovation hotspot (Centre for Cities,

September 2023, Innovation hotspots, Clustering the New Economy), which is essentially where firms cluster together in terms of sharing infrastructure and access to workers. The SLP will need to consider how best to facilitate the environment for businesses, positioning our city, town and other centres in a way that embraces growth, flexibility, change and innovation.

- 5.38 In Gloucester City, longstanding regeneration opportunities are coming to fruition with the development of the Forum, which will provide a new digital and technology campus with space for approximately 1,000 jobs, 131-bedroom hotel, new homes, leisure and retail. The University of Gloucestershire are also developing a new city centre campus which will provide teaching facilities for 4,500 students.
- 5.39 Tewkesbury Borough is an established investment location with a diverse range of economic sectors including advanced manufacturing and engineering, construction, transport, technology, financial services and creative industries. Tourism is also a particularly important industry.

- 18. What economic and regeneration needs should the Strategic and Local Plan address in supporting businesses to invest, expand and adapt?
- 19. How should the Strategic and Local Plan best seek to accommodate employment needs and provide an environment that is attractive to inward investment?
- 20. How should the Strategic and Local Plan support and encourage rural employment?

Retail and city / town centres

- 5.40 Our city and town centres, as well as smaller village, farm, and neighbourhood shops, are really important. In addition to providing local access to shops, services and facilities, they often form the focus within communities, providing the opportunity for interaction between people, and a source of local employment.
- 5.41 Within our area, there are a wide range of different retail centres that perform different but equally important roles. Within the JCS, there is a hierarchy of city and town centres. This identifies Cheltenham Town Centre and Gloucester City Centre as main centres that offer a wide range of different things, and that have a wide catchment area, acting as sub-regional centres, with people living in areas such as the Forest of Dean, the Cotswolds, Tewkesbury Borough and Stroud Borough using them on a regular basis for shopping, leisure and services.
- 5.42 There are many smaller town centres that provide an important role in supporting the needs of local people and a wide rural area, i.e., Tewkesbury, Winchcombe and Bishop's Cleeve.

 These tend to offer limited range of food stores, clothing and essential services such as a post office.
- 5.43 Below this, there are smaller centres still that have a much more community/neighbourhood focus, referred to as either 'local centres', district centres', or 'neighbourhood centres'.

 These tend to provide a small number of shops, services and facilities that meet people's day-to-day needs, usually including a food shop plus maybe a post office, takeaways, pub and community hall.
- 5.44 Over the past few years, most centres have undergone significant change and challenge. The way people shop and use city and town centres has shifted away from shopping, which has traditionally been their main role. People now look for shopping and leisure experiences, and good quality and varied hospitality. Increasingly, people shop online or use retail parks.
- 5.45 There is now a need to rethink the role of our city and town centres and establish a long-term strategy that allows them to be flexible, adapt, evolve and thrive. Given their historic nature we need a strategy that enables flexible adaptation, while being respectful of conservation.
- 5.46 To help the councils consider how best to plan for our city, town and village centres, independent consultants prepared a Retail Study. It assessed the 'health' of centres at a point in time and considers strategy and policy options to ensure they remain important and respond to the needs of the community and visitors. Alongside this, an assessment looked at future economic forecasts to understand if it's likely to be necessary to plan for more retail units over the lifetime of the plan.
- 5.47 For the main three city and town centres in our area, the 'health check' is summarised below; however, in responding to the questions, we invite comments on any centre in the area. It is important to note that this assessment was completed in 2019 and since then changes will have occurred. It is likely the assessment will be updated through the preparation of the SLP.

Gloucester City Centre

- a) Factors such as a reduction in 'turnover' and an increase in vacancies suggest a city centre that is vulnerable and at risk from increased competition elsewhere (for example out of centre retail parks). Proposals for retail development outside of the traditional city centre should be carefully assessed.
- b) The delivery of Kings Quarter regeneration / the Forum, refurbishment/redevelopment of Kings Walk Shopping Centre, and redevelopment of the former Debenhams building for a University of Gloucestershire campus are all important in improving the quality of offer and bringing more people into the city centre.
- c) The quality and choice of shops was considered good, but with a need for better quality retail units. Planning strategy and policies should support refurbishment, redevelopment and reconfiguration of existing shops and units, and focus on a smaller area.
- d) Policies should seek complementarity between the traditional city centre and the Docks/Gloucester Quays.
- e) Since the study was completed Gloucester City Council has been proactive in working with stakeholders and partners in driving forward regeneration and has recently adopted a new City Centre Vision, which is now moving to the delivery stage.

Cheltenham Town Centre

- a) Cheltenham has the strongest town centre in the area, with the highest number of shops and services (and higher than the national average). When last assessed, vacancies were low.
- b) Since then, Cheltenham Borough Council has been proactive in putting a vacant units action plan in place and is working alongside the Cheltenham BID, landlords and agents to have collective responsibility to drive change.
- c) There is a small need for food shopping to provide for the need of the community over the period of the Plan and this should be directed to the town centre which lacks a decent sized food store.

Tewkesbury Town Centre

- a) Plays an important role for residents of the town, the wider rural area and tourists. The mix of shops, services and facilities is broadly comparable to other similar towns, but with a growing number of vacancies at the time the study was undertaken.
- b) The key future challenge for Tewkesbury will be to create and maintain its own distinctive role and for it to adapt and meet the needs of the local community and visitors.
- c) Healings Mill and Spring Gardens offer opportunities to improve the offer of the town.
- 5.48 The assessment concludes that there is very little need for additional retail floorspace up to 2041. In fact, there is forecast to be an oversupply in some areas. The exceptions are a small amount of floorspace for food shops in Cheltenham and Bishop's Cleeve, and small-scale provision to support new communities at larger developments through local / neighbourhood shopping centres.
- 5.49 Outside of the main city and town centres, village and farm shops, community facilities, such as village halls and public houses and local services are essential to support communities in meeting everyday needs. There is a role for planning policies to protect these important community facilities and support their diversification.

- 21. How could the Strategic and Local Plan best enable change and encourage investment to support our city and town centres to adapt, evolve and thrive?
- 22. How can the Strategic and Local Plan protect and encourage essential shops, services and facilities in villages and rural areas?

Infrastructure

- 5.50 National planning policy sets out that Plans should set out the policy requirements for the contributions expected from different types of development and where necessary, from different sites. This should set out the policy requirements for the level and types of affordable homes and supporting infrastructure, including (but not limited to) education, transport, health, green and blue infrastructure, and digital infrastructure. Policies of the Plan should also seek to ensure the timely provision of the infrastructure required to support the level of development proposed.
- 5.51 There are several key issues affecting the delivery of sites and associated infrastructure. The use of greenfield sites may raise viability issues due to the need for new infrastructure, or environmental constraints such as flood risk which will need to be mitigated. However, brownfield (sometimes described as Previously Developed Land) often pose their own viability challenges.
- 5.52 Further evidence will be produced to help better understand these issues and deliver the infrastructure needed to support sites. There will be a need to balance the need for physical infrastructure against the requirements of other policy considerations such as affordable housing and green infrastructure. The timing of infrastructure delivery in association with new development will need to be carefully considered and identifying funding for infrastructure will be critical. An Infrastructure Delivery Plan (IDP), which identifies the types of infrastructure needed as well as costings, will be produced alongside the SLP, as will an assessment to ensure it is affordable (called a Viability Assessment).
- 5.53 New homes and employment will need to have new infrastructure, for example schools, roads, public transport, health services, and recreation provision. This will need to be funded through central and local government funding streams and contributions from developers.
- 5.54 In some cases, it may be necessary to safeguard routes for longer term infrastructure projects. Safeguarded is a technical term that aims to protect infrastructure projects, such as public transport, highways or other infrastructure such as pipelines, from conflicting developments. Safeguarded areas include land that will need to be identified as it will likely be needed for such projects.

- 23. What types of infrastructure do you consider are most critical to be delivered alongside new development?
- 24. Given their size, if strategic scale new settlements were to form a part of the Strategic and Local Plan, what accompanying infrastructure would be necessary?
- 25. What key services and facilities do you consider most important in deciding if a rural settlement is a suitable location for new homes and other forms of development?
- 26. Should the Strategic and Local Plan safeguard sites or routes for longer term infrastructure projects?

6. Planning for sustainable development

- 6.1 The SLP is required to plan positively for the development needs of the area, including new homes, employment, commercial uses and traveller communities. At this early stage in the process the councils have various sources of evidence to draw on as a starting point. This evidence will be updated, and new evidence produced to support the Plan, such as updated flood risk assessments. The councils also need to consider whether there are any alternatives approaches that should be considered.
- 6.2 Through this consultation the councils are considering different approaches to how development needs could be delivered in a way that meets the draft Vision and Strategic Objectives.

The Existing Strategy

- 6.3 The existing approach to delivering growth is set out in the adopted JCS. It guides the location of new development based on a 'settlement hierarchy'. The key urban areas of Cheltenham and Gloucester are identified as the focus for new development where housing and employment needs can be provided close to where they are needed and where occupiers of new development can benefit from the existing and enhanced sustainable transport network.
- 6.4 Given that there is only limited land for development within Cheltenham ad Gloucester, the strategy also relied on urban extensions to their built-up areas, mostly on land within Tewkesbury Borough Council's area.
- 6.5 Tewkesbury town itself plays a lesser role for new housing and economic development due to its small size. In turn, a network of Rural Service Centres (Winchcombe and Bishop's Cleeve) and a number of smaller Service Villages provide for needs within the rural area.
- 6.6 In preparing the SLP, we need to consider afresh what the development strategy should be in the future, and whether it ought to continue to be based on the settlement hierarchy described above.
- 6.7 We have done this through the identification of six distinct scenarios, commonly known as 'spatial options'. They have been considered in isolation, the aim being to test the implications of each option and understand their 'pros' and 'cons'. To help with this, we have considered site opportunities currently being promoted to the councils for development, to understand the geographical spread. This, along with our ongoing evidence review, engagement with stakeholders and the findings of this consultation will be used to build up a preferred approach, which will be introduced at the next stage of consultation.
- 6.8 None of these scenarios would, on their own, deliver sustainable development; the final strategy will be a combination of different elements.
- 6.9 It is essential to note that no policy or site allocations are being put forward at this stage of the plan-making process. Information contained in the accompanying evidence base includes Housing and Economic Land Availability Assessments (HELAA), which Government requires councils to produce. The HELAA is a broad preliminary assessment, including mapping, of the individual sites which have been submitted to the councils for consideration as development options. The various diagrams in this consultation document are taken from

the HELAA. They illustrate diagrammatically the various sites and locations that are currently being promoted to the councils, which would be associated with each of the six growth scenarios, as set out earlier. It is important to note that the inclusion of land on any accompanying maps or diagrams does not mean that the land is suitable for development, or that the land is necessarily available for development, or even that it will be supported by any of the councils. Furthermore, any such maps or diagrams do not have any planning status. Any allocations of land will be made at a later stage of the SLP process.

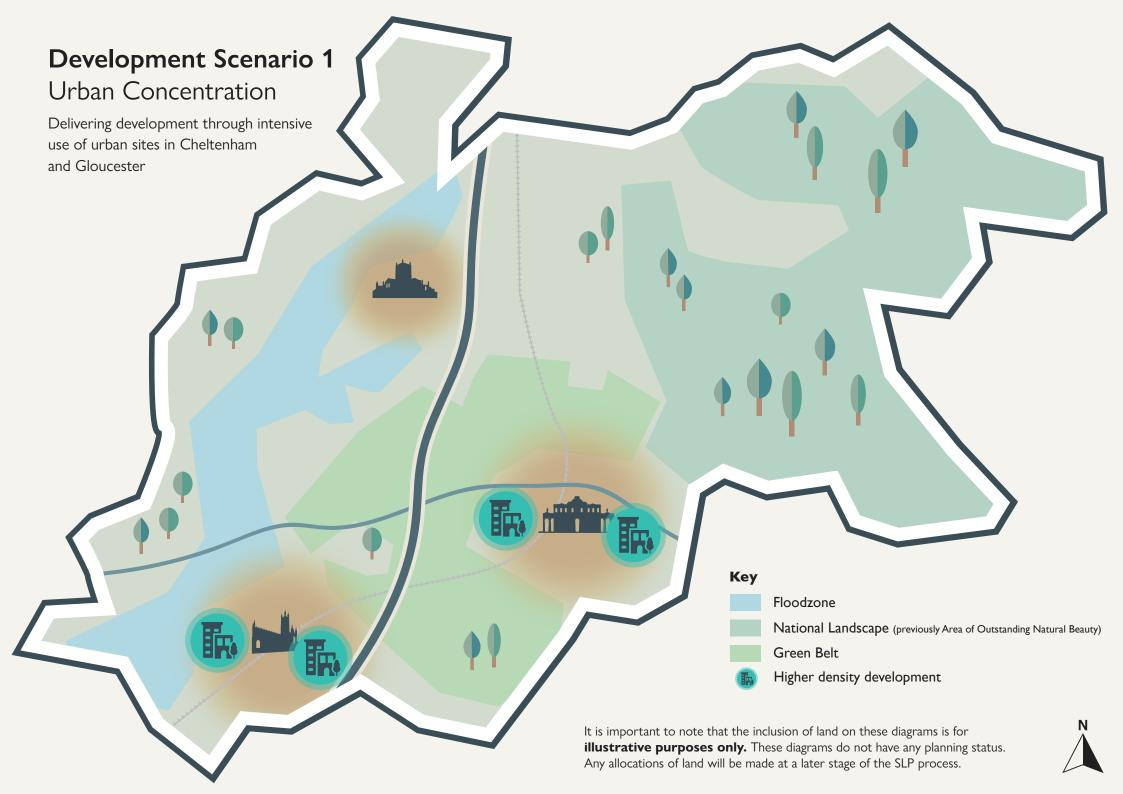
The scenarios

- 6.10 The six different development scenarios tested at this stage are:
 - 1. Urban concentration
 - 2. Urban extensions
 - 3. Urban extensions, avoiding the Green Belt
 - 4. New strategic settlements
 - 5. Rural dispersal
 - 6. Sustainable transport
- 6.11 As a starting point for all the scenarios, we have included all currently known site opportunities in the urban areas (also known as 'baseline capacity'). Full details of this are available on the website. This is because it's important to ensure that all brownfield sites, and those in urban areas are identified in the first instance, before then considering other options, including those on undeveloped land (i.e., green field).
- 6.12 The section below summarises the main conclusions of the assessment, including the pros and cons. Each is accompanied by a diagram / visual representation, showing the general location of development options.
- 6.13 Through this consultation, we would like your feedback on the different scenarios, the assessments we have undertaken, and whether there are any other scenarios you think we should consider. This consultation is also a further opportunity for additional site opportunities to be submitted for the councils to consider. This includes all forms of development, including housing, employment/industrial, retail/ commercial, and that for traveller communities. Details of how to submit a site are available on the website.
- 6.14 It's also an opportunity for those who have already submitted a site to the councils to provide any new or updated information they may have to help the councils consider the opportunity fully.

Scenario 1 Urban concentration

- 6.15 This option would involve much more intense development than would traditionally be expected on urban sites in Gloucester and Cheltenham, particularly on previously developed land. This would include substantial increases in densities; higher buildings even in more sensitive areas such as Conservation Areas; conversions or rebuilding of retail or other town centre properties into housing or mixed-use schemes.
- 6.16 This differs from the baseline position. This means that the number of homes that could fit on the land would be pushed as high as possible.

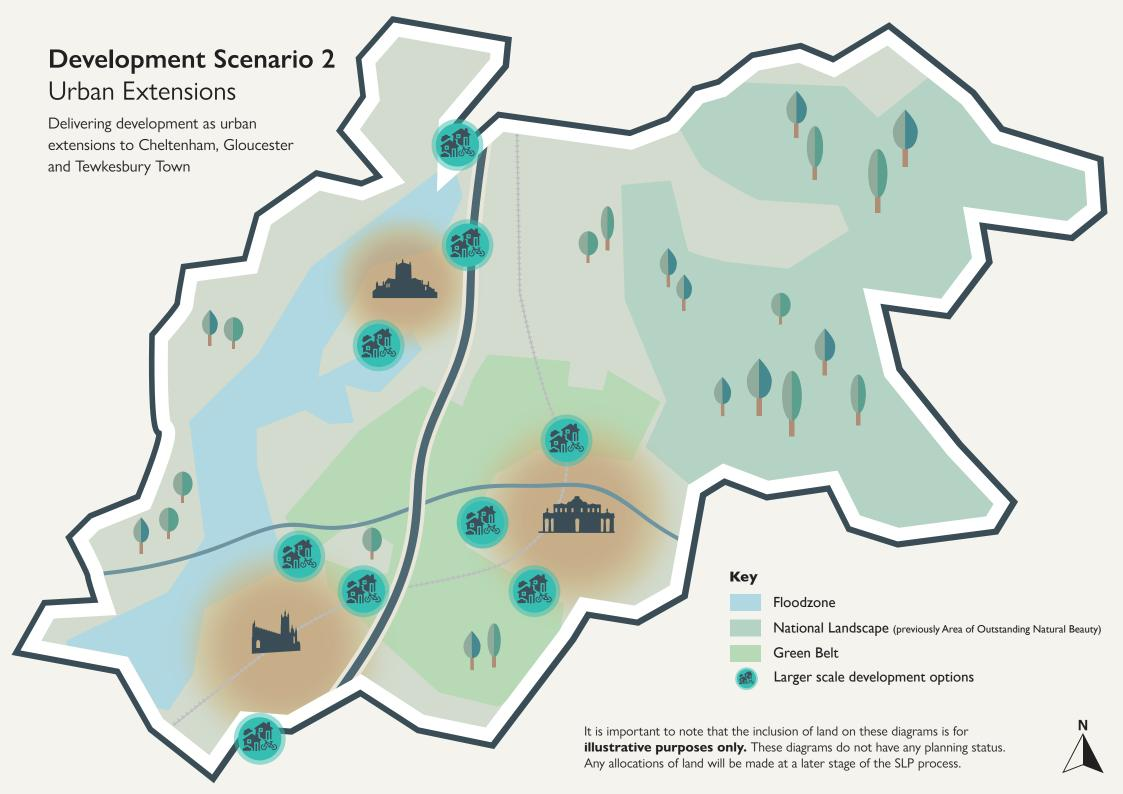
Pros	Cons
 More people living in and using shops, services and facilities in the main city and town centres. Bringing more life and vitality to the city and town centres, including at night. Concentrated development in urban areas, supporting use of bus and rail, walking, cycling and car clubs. Supports maximum use of 'previously developed land' and urban regeneration. Protects the existing Green Belt and minimises the loss of greenfield sites and higher quality agricultural land. 	 On its own, along with baseline capacity, would not deliver sufficient new homes and jobs. Would only provide for a limited range of housing types, sizes and tenures (based on higher density schemes). Could lead to loss of some existing employment and commercial space to housing. Increased journey lengths as housing and economic growth diverted to alternative locations outside of the SLP area. Likely harm to the setting and significance of important heritage assets and character of the urban area. Limited opportunity to deliver climate change mitigation measures, strategic and community infrastructure. Potential strain on existing social and community infrastructure, such as schools and health facilities.



Scenario 2: Urban extensions

- 6.17 This option would mean seeking to deliver development as urban extensions to the key urban areas of Cheltenham, Gloucester and Tewkesbury Town, and could include sites which fall within the designated Green Belt. The development strategy of the JCS focused on such extensions as a means of meeting some of the housing needs of Gloucester and Cheltenham. In addition, several areas of land were removed from the Green Belt and 'safeguarded' for longer term development needs.
- 6.18 Urban extensions may be one of the most effective ways of supporting high quality public transport infrastructure such as the Mass Rapid Transit scheme proposed in Gloucestershire County Council's Local Transport Plan.
- 6.19 Nevertheless, it will need to be demonstrated through the SLP if new urban extensions, including the previously 'safeguarded' sites, should form part of the preferred development strategy for our area.
- 6.20 As with all options, this includes the urban capacity of Gloucester and Cheltenham as a starting point.

Pros Cons Likely range of available sites may Loss of some Green Belt land and enable housing and economic needs to potentially reducing the gap between Gloucester, Cheltenham, and Bishop's be met in full. Development can be delivered close to Cleeve. where the need arises, reducing the Loss of greenfield land. likelihood of unnecessary travel into and Potential loss of higher quality out of the area. agricultural land for food production. Provides the opportunity for a wide range of housing types, sizes, and tenures to meet local need. Urban extensions to existing urban areas would increase the catchment population to shops, services and facilities in city and town centres, access to employment opportunities, and existing/improved public transport, walking, and cycling (depending on location). Would provide opportunity to be supported by high quality public transport infrastructure such as Mass Rapid Transit. Opportunity to enable sites to be comprehensively planned to incorporate social, economic and environmental infrastructure, e.g. everyday shops and services and open spaces.



Scenario 3: Urban extensions, avoiding the Green Belt

- 6.21 This option would mean seeking to deliver development as urban extensions to the key urban areas of Cheltenham, Gloucester and Tewkesbury Town, but avoiding the Green Belt. This scenario has been identified because the government attaches great importance to Green Belt and the NPPF makes clear that its boundaries should only be altered where exceptional circumstances to do so are fully evidenced and justified through a Local Plan. For this reason, the role of the Green Belt in planning for long-term growth is subject of much national debate.
- 6.22 Given the existing Green Belt is concentrated around Gloucester and Cheltenham, and between Cheltenham and Bishop's Cleeve, it is appropriate to explore, as part of this consultation, the merits and consequences of a strategy which would support urban extensions to the main urban areas but excluding designated Green Belt land.
- 6.23 The inclusion of this scenario is not to say that Green Belt considerations are of any greater significance than protected areas such as the Area of Outstanding Natural Beauty, or Sites of Special Scientific Interest. However, such designations have statutory protection whereas Green Belt land is, as a matter of national policy, designated as a means of managing urban growth, rather than providing environmental protection. This scenario would include land which was previously removed from the Green Belt in the JCS and 'safeguarded' to meet longer term needs.
- 6.24 As with all options, this includes the urban capacity of Gloucester and Cheltenham as a starting point.

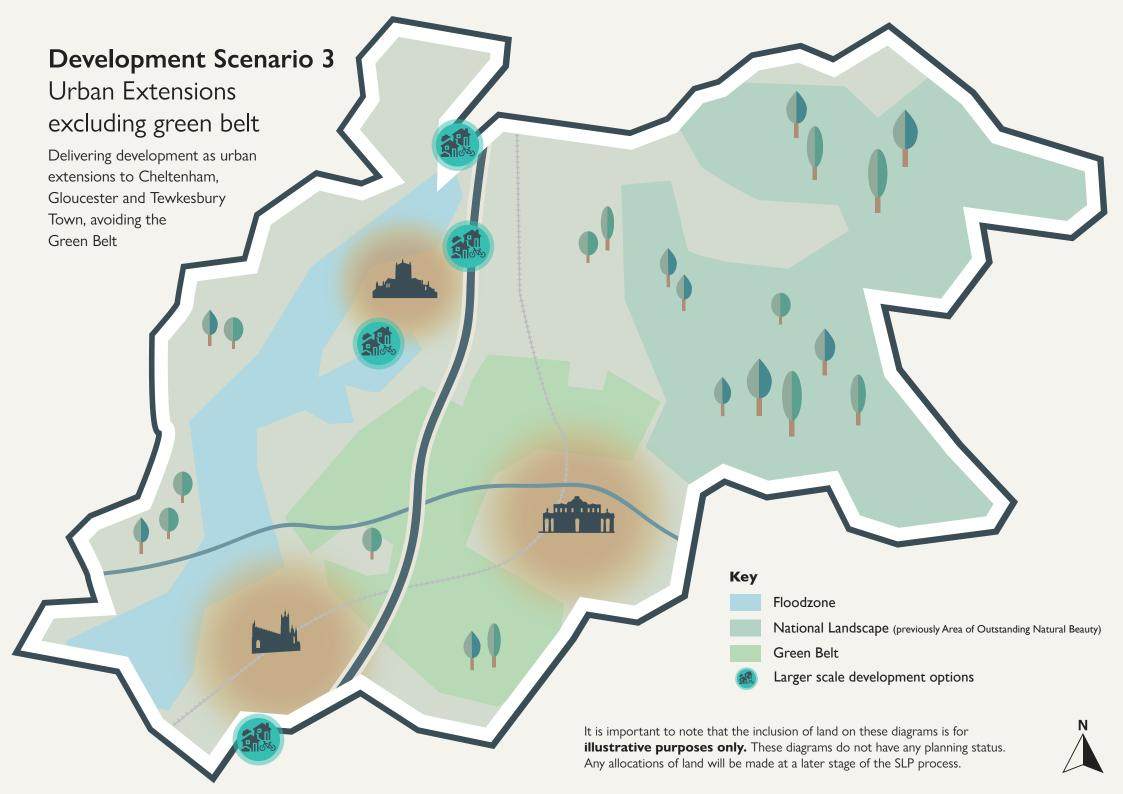
Pros

Protects the existing Green Belt, limits the loss of green field sites and higher quality agricultural land.

- Some benefits from an increased catchment population to shops, services and facilities in city and town centres, access to employment opportunities, and existing/improved public transport, walking and cycling, due to constraint on development and less sustainable locations.
- Would provide opportunity to be supported by high quality public transport infrastructure such as Mass Rapid Transit.
- Some opportunity to enable sites to be comprehensively planned to incorporate social, economic and environmental infrastructure, e.g. everyday shops and services and open spaces

Cons

- On its own, along with baseline capacity, would not deliver sufficient new homes and jobs. Would only provide for a limited range of housing types, sizes and tenures (based on higher density schemes).
- Increased journey lengths as housing and economic growth diverted to alternative locations outside of the SLP area.
- Loss of greenfield land
- Potential loss of higher quality agricultural land for food production.



Scenario 4: New strategic settlement

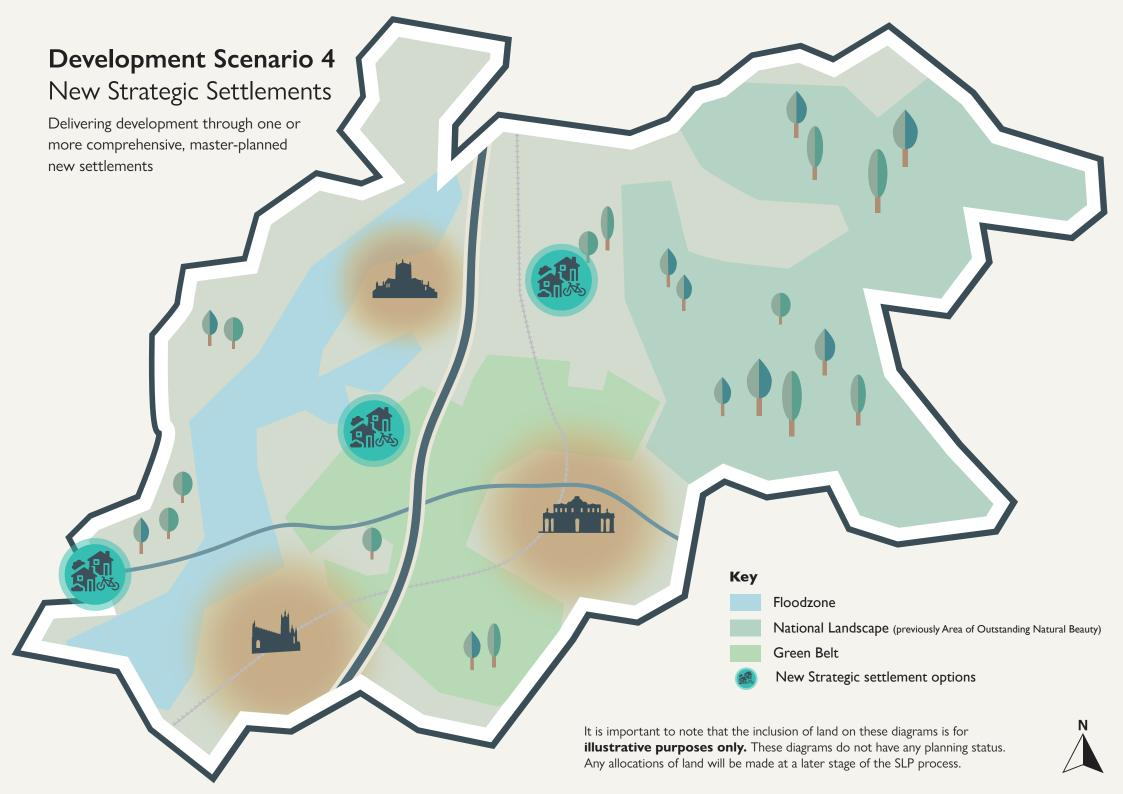
- 6.25 This option would mean seeking to deliver development through one or more comprehensive, master-planned new settlements, of a minimum of around 4,000 new homes with supporting infrastructure. Currently, three such potential locations have been identified based on information submitted on behalf of landowners/promoters. The locations are around Boddington on land to the south of the A4109 between the A38 and M5 corridors. A further potential option is presented straddling the boundary of Tewkesbury Borough and the Forest of Dean between Churcham and Highnam in the south west of the SLP area. The third option lies to the east of the M5 at Ashchurch on the edge of the built-up area of Tewkesbury.
- 6.26 The latter option the Tewkesbury Garden Town was awarded Garden Town status by the Government in 2019. In this context, Tewkesbury Borough Council is currently establishing a programme to work with local people and landowners/developers to plan for a large sustainable new settlement consisting of a wide mix of homes together with the supporting infrastructure required such as schools, health, transport, green infrastructure and other community facilities. Gloucestershire County Council and National Highways are also, as the relevant local highway authorities, drawing up detailed proposals for major improvements to Junction 9 (M5). This would both address existing recognised pressures on the strategic road network as well as potentially provide the additional road capacity necessary to support the development of the proposed Garden Town. The overall planning merits of the proposed Tewkesbury Garden Town will be assessed formally through this SLP process alongside other development options being promoted by others as part of the overall development strategy for the Cheltenham Tewkesbury Gloucester area.
- 6.27 As with all options, this includes the urban capacity of Gloucester and Cheltenham as a starting point.

Pros

- Dependent on location, could reduce the need to build on the designated Green Belt (except at Boddington).
- Would concentrate development in the rural area whereas otherwise would be a larger number of scattered sites.
- Would enable provision of a wide choice of housing sizes, types and tenures, and a choice of types of employment space.
- Once delivery is underway, could provide greater certainty over longterm supply of housing.
- Opportunity to enable sites to be comprehensively planned to incorporate social, economic and environmental infrastructure, e.g., everyday shops and services and open spaces.
- Could enable provision of accessible local/district centres and everyday facilities and services such as schools, libraries and health facilities; provide extensive climate change mitigation measures; on-site biodiversity net gain; green spaces; flood water management; allotments; large scale renewable energy and community buildings.
- Dependent upon location, could provide or enhance bus/rail services, support car clubs, and promote active travel by walking and cycling.

Con

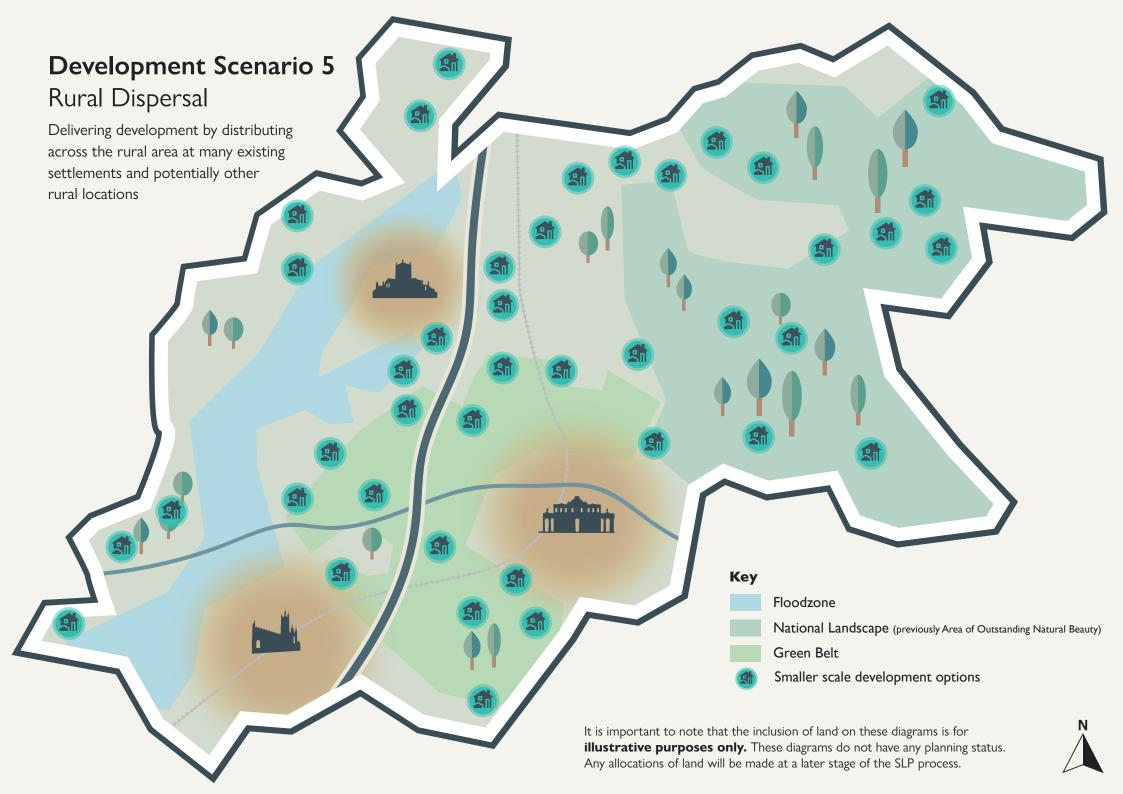
- Would result in the loss of greenfield land.
- Could potentially lead to loss of higher quality agricultural land.
- Unlikely to provide for all of the new homes and jobs needed resulting in worsening housing unaffordability and constrained economic growth.
- May not provide homes and jobs where they may be needed close to urban and rural settlements.
- Would require longer lead-in times before homes and employment spaces are built given the amount of work needed to prepare masterplans and coordinate the provision of transport and community infrastructure.
- Dependent on location, may not support the vitality and viability of larger city and town centres.
- Investment in rural shops, services and facilities would not be supported.



Scenario 5: Rural dispersal

- 6.28 This option would mean distributing growth widely across the rural area by encouraging development at many existing settlements and potentially other rural locations (such as redundant industrial sites or farm complexes). This would mean the smallest of hamlets and villages could contribute to meeting overall development needs, even where they are not currently recognised in the JCS settlement hierarchy as Rural Service Centres or Service Villages.
- 6.29 As with all options, this includes the urban capacity of Gloucester and Cheltenham as a starting point.

Pros Cons Could support the re-use of redundant Would likely harm the character and rural sites and buildings. setting of existing settlements and Would be likely to safeguard the Green surrounding countryside. Unlikely to provide for the full amount of Belt. Could provide significant potential for new homes and jobs needed, resulting in worsening housing affordability, and supporting thriving and vital rural communities by supporting shops, constrained economic growth. services and facilities, and rural Increased journey lengths likely as employment. housing and economic growth diverted to alternative locations outside of the SLP Would provide many choices for people to live and work in the area. May not provide for a full range of countryside where they may have family or employment ties. housing sizes, types and tenures as a result of dispersing development thinly. Would make significant contribution to providing affordable housing in rural May not provide a suitable range of areas. locations and types of employment space. Unlikely to enable sites to be comprehensively planned to incorporate social, economic and environmental infrastructure, e.g. everyday shops and services and open spaces. Unlikely to support existing or new public transport, leading to greater dependency on the private car and road congestion, particularly for travel to larger built-up areas. Could lead to conflict between new homes, jobs and agriculture as a result of rural densification. Would potentially add to pressure on existing rural services, facilities and other community infrastructure.



Scenario 6: Sustainable transport scenario

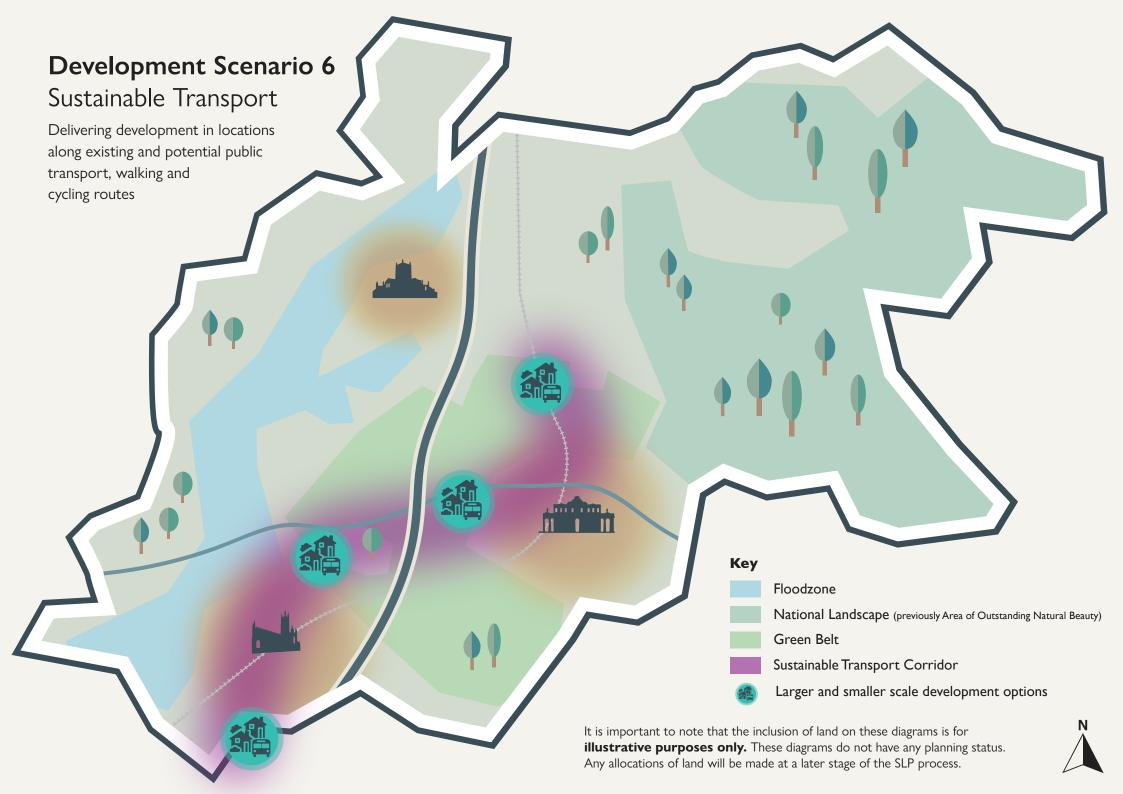
- 6.30 This option would mean delivering development in locations along existing and potential high frequency public transport, walking and cycling routes. It draws on the broad objectives of Gloucestershire County Council as the body responsible for managing road and public transport networks. The Local Transport Plan in particular, promotes sustainable travel. Development under this scenario would need to be integrated in, or linked to, existing high frequency bus routes, Gloucestershire cycle spine and the proposed Gloucestershire Mass Rapid Transport system, which is a longer-term aspiration. Furthermore, all the local authorities in Gloucestershire have agreed a Statement of Shared Intent to in principle to reduce carbon emissions from transport in line with science-based targets to achieve net zero ambitions by 2050.
- 6.31 Adopting a sustainable transport strategy as part of the SLP would therefore mean prioritising new sites for housing and economic development in locations which would maximise people's choice to travel by means other than the car to access services, facilities and jobs. This would also tend to reduce the need to travel at all and would help reduce carbon emissions.
- 6.32 As with all options, this includes the urban capacity within Gloucester and Cheltenham as a starting point.

Pros

- A pattern of growth which would provide optimum accessibility by sustainable transport and active travel, making a significant contribution to creating a more sustainable Gloucestershire and mitigating the effects of climate change.
- Development close to main existing settlements would provide opportunities for accessing larger shops, services and facilities and jobs by connecting with existing and enhanced sustainable transport networks and the opportunity for active travel.
- Would enable a significant proportion of, or all, housing and employment needs to be met close to where they arise, reducing the likelihood of unnecessary travel into and out of the JSP area.
- Could provide a wide range of housing sizes, types and tenures; and a choice of employment space.
- Strategic scale development in locations along mass transit routes would support the vitality and viability of city and town centres and enable clusters of employment growth close to large built-up areas.
- Would support the development of brownfield sites within and adjoining large settlements.
- Opportunity to enable sites to be comprehensively planned to incorporate social, economic and environmental infrastructure, e.g. everyday shops and services and open spaces.

Cons

- Would result in the loss of designated Green Belt between Cheltenham, Gloucester and Bishop's Cleeve, green field sites and potentially higher quality agricultural land available for food production.
- Could result in the coalescence of Cheltenham and Gloucester in particular.
- Growth of Gloucestershire Airport could be a constraint on development between Cheltenham and Gloucester; and conversely limit options for future growth at the airport.
- Could divert growth and investment, including transport infrastructure, away from the rural area.
- Would not generally meet the needs of the rural economy or provide development in locations served by strategic road infrastructure.



- 27. Are there any additional development scenarios that should be considered?
 - a. If yes, please describe what they are.
- 28. Are the pros and cons identified for the six development scenarios a fair and accurate assessment?
 - a. If not, which one(s) and what are your reasons?
- 29. Which of the development scenarios, or combination of them, do you consider the most appropriate for the Strategic and Local Plan?
- 30. Are there any places not currently identified in the rural settlement hierarchy, which could/should be included?

7. Conclusions and next steps

- 7.1 This consultation is the first step in the preparation of the SLP and is intended to ask a broad range of questions to help understand what the Plan should cover. The feedback provided through this consultation will be reviewed and used to shape the draft plan.
- 7.2 However, this consultation is an opportunity for stakeholders and the community to express any other issues, concerns or opportunities that do not easily fit within any of the key questions set in this consultation document.

- 31. Is there anything else you would like to raise has anything been missed, or are there any general comments you would like to make?
- 7.3 The next full consultation is programmed for early 2025. This is intended to be a draft plan, which will include a preferred strategy, proposed site allocations and draft policies. Full details are available in the SLP website.

8. Summary of questions

Strategic and Local Plan

- 1. The SPL covers a minimum of 15 years, how far into the future should the Strategic and Local Plan cover?
- 2. Are there any strategic policy topics, not identified above (paragraph 2.4), which should also be considered?
- 3. What local policy topics are unique to only a council area, neighbourhood or community?

Draft Vision and Strategic Objectives

- 4. Do you agree with the draft Vision?
 - a. If not, what changes would you like to see?
- 5. Do you agree with the draft Strategic Objectives?
 - a. If not, what changes would you like to see?

Planning for climate change and nature recovery

- 6. In what ways do you consider the Strategic and Local Plan can most effectively address the impacts of climate change?
- 7. What measures and standards should the Strategic and Local Plan introduce in respect of the:
 - a. Construction and operation of new buildings?
 - b. Retention and reuse of existing buildings?
- 8. Should the Strategic and Local Plan require more than the mandatory minimum 10% Biodiversity Net Gain through development?
- 9. Are you aware of any land that could be identified for environmental purposes, such as wildlife / biodiversity net gain, recreation, flood risk mitigation, cooling and shading, carbon storage and food production?
- 10. Which key services and facilities do you think are most important to be provided within easy reach of developments?
- 11. Should we allocate sites in the SLP specifically for renewable energy generation or storage?
 - a. If so, what forms of renewable energy would be appropriate and in which locations?

Planning for new homes and businesses

New Homes

- 12. Should the Strategic and Local Plan use the local annual housing need calculation from the Standard Method?
 - a. If no, please set out what you consider the councils should use instead.

- 13. Are there any constraints or other reasons why the number of houses to be actually planned for in the Strategic and Local Plan should differ from calculated needs?
- 14. Are there any specific types, sizes or tenures of housing that the SLP should require for particular groups in the community?
 - a. If so, please explain further.

Traveller Communities

- 15. Should sites for traveller communities be provided as part of large developments for housing and/or employment?
- 16. Are there any other ways that sites for traveller communities could be met in our area?
- 17. What site characteristics and locations would be most suitable for different traveller communities?

Jobs and the economy

- 18. What economic and regeneration needs should the Strategic and Local Plan address in supporting businesses to invest, expand and adapt?
- 19. How should the Strategic and Local Plan best seek to accommodate employment needs and provide an environment that is attractive to inward investment?
- 20. How should the Strategic and Local Plan support and encourage rural employment?

Retail and town centres

- 21. How could the Strategic and Local Plan best enable change and encourage investment to support our city and town centres to adapt, evolve and thrive?
- 22. How can the Strategic and Local Plan protect and encourage essential shops, services and facilities in villages and rural areas?

Infrastructure

- 23. What types of infrastructure do you consider are most critical to be delivered alongside new development?
- 24. Given their size, if strategic scale new settlements were to form a part of the Strategic and Local Plan, what accompanying infrastructure would be necessary?
- 25. What key services and facilities do you consider most important in deciding if a rural settlement is a suitable location for new homes and other forms of development?

26. Should the Strategic and Local Plan safeguard sites or routes for longer term infrastructure projects?

Planning for sustainable development

- 27. Are there any additional development scenarios that should be considered?
 - a. If yes, please describe what they are.
- 28. Are the pros and cons identified for the six development scenarios a fair and accurate assessment?
 - a. If not, which one(s) and what are your reasons?
- 29. Which of the development scenarios, or combination of them, do you consider the most appropriate for the Strategic and Local Plan?
- 30. Are there any places not currently identified in the rural settlement hierarchy, which could/should be included?

Conclusions and Next Steps

31. Is there anything else you would like to raise – has anything been missed, or are there any general comments you would like to make?